

# Agenda

## **Council Meeting**

Monday 27 November 2023, 7:00 pm Dandenong Civic Centre, 225 Lonsdale Street, Dandenong, Victoria 3175

## greaterdandenong.vic.gov.au

## **Council Meeting Details**

At the time of printing this Agenda, the Council Meeting to be held on Monday 27 November 2023, will be open to the public to attend in person but will be subject to venue seating capacity. This will be a hybrid meeting consisting of Councillors attending in person and remotely.

If we are unable to accommodate you indoors, you will still be able to watch the webcast live on the Urban Screen in Harmony Square. To view the webcast and stay informed about the status of Council Meetings please visit Council's website.

The Civic Centre basement carpark will be opened to all members of the public during library opening hours. Any parking in this area will be subject to availability and time limits as notified by any signage posted.

**Cr Sean O'Reilly** 

Cr Loi Truong

Cr Sophaneth (Sophie) Tan

## **Your Councillors**

Mayor Lana Formoso

Cr Tim Dark

Cr Rhonda Garad

**Cr Richard Lim** 

Cr Angela Long

**Cr Jim Memeti** 

**Cr Bob Milkovic** 



We acknowledge the Traditional Owners and Custodians of this land, the Bunurong People, and pay respect to their Elders past and present.

We recognise and respect their continuing connections to climate, Culture, Country and waters.



(03) 8571 1000

@ council@cgd.vic.gov.au



TTY: 133 677 Speak and listen: 1300 555 727 Online: relayservice.gov.au

Acknowledging Bunurong Country Follow us:

F) (0) (7) (-) (in)

🔊 greaterdandenong.vic.gov.au





## **COUNCIL OBLIGATIONS AND AGENDA REPORTS**

Council has several obligations in relation to its Community Vision, Council Plan, Instruments of Legislation and Council policy. These are summarily considered in each Agenda report and further details are added as required. The obligations are as follows:

#### Community Vision 2040 (Community Vision | Greater Dandenong Council)

After consultation with the Greater Dandenong community on what kind of future they wanted for themselves and our city, the Greater Dandenong People's Panel developed a new Community Vision for 2040:

The City of Greater Dandenong is a home to all. It's a city where you can enjoy and embrace life through celebration and equal opportunity. We harmonise the community by valuing multiculturalism and the individual. Our community is healthy, vibrant, innovative and creative. Our growing city is committed to environmental sustainability. Welcome to our exciting and peaceful community.

Reports in this Agenda will identify when any of the above principles are relevant.

#### The Council Plan 2021-25 (Council Plan 2021-25 | Greater Dandenong Council)

The Council Plan describes the kind of future the Council is working for, and how Council will do this over four years. The Council Plan has the following key strategic objectives:

- A socially connected, safe and healthy city
- A city that respects and celebrates diversity, our history and the arts
- A city of accessible, vibrant centres and neighbourhoods
- A green city committed to a sustainable future
- A city that supports entrepreneurship, quality education and employment outcomes
- A Council that demonstrates leadership and a commitment to investing in the community.

Reports in this Agenda will identify when any of the above principles are relevant.

#### The Overarching Governance Principles of the Local Government Act 2020

Section 9 of the *Local Government Act* 2020 states that a Council must in the performance of its role give effect to the overarching governance principles. These are:

- a) Council decisions are to be made and actions taken in accordance with the relevant law;
- b) priority is to be given to achieving the best outcomes for the municipal community, including future generations;
- c) the economic, social and environmental sustainability of the municipal district, including mitigation and planning for climate change risks, is to be promoted;
- d) the municipal community is to be engaged in strategic planning and strategic decision making;
- e) innovation and continuous improvement are to be pursued;
- f) collaboration with other Councils and Governments and statutory bodies is to be sought;
- g) the ongoing financial viability of the Council is to be ensured;
   h) regional, state and national plans and policies are to be taken into account in strategic planning and
- decision making;the transparency of Council decisions, actions and information is to be ensured.

Also, in giving effect to the overarching governance principles above, a Council must take into account the following supporting principles:

- a) the community engagement principles (section 56);
- b) the public transparency principles (section 58);
- c) the strategic planning principles (section 89);
- d) the financial management principles (section 101);
- e) the service performance principles (section 106).

Reports in this Agenda will identify when any of the above principles are relevant.



#### The Gender Equality Act 2020

The *Gender Equality Act 2020* came into operation on 31 March 2021 and requires councils to take positive action towards achieving workplace gender equality and to promote gender equality in their policies, programs and services. The objects of the Act are as follows:

- a) to promote, encourage and facilitate the achievement of gender equality and improvement in the status of women; and
- b) to support the identification and elimination of systemic causes of gender inequality in policy, programs and delivery of services in workplaces and communities; and
- c) to recognise that gender inequality may be compounded by other forms of disadvantage or discrimination that a person may experience on the basis of Aboriginality, age, disability, ethnicity, gender identity, race, religion, sexual orientation and other attributes; and
- d) to redress disadvantage, address stigma, stereotyping, prejudice and violence, and accommodate persons of different genders by way of structural change; and
- e) to enhance economic and social participation by persons of different genders; and
- f) to further promote the right to equality set out in the Victorian Charter of Human Rights and Responsibilities and the Convention on the Elimination of All Forms of Discrimination against Women.

Council is obligated to think about how its programs and services affect different people and different communities and how we can avoid reinforcing unintentional inequalities. Reports authors must consider the requirements of the *Gender Equality Act* 2020 and Council's Diversity, Access and Equity Policy when asking Council to consider or review any issues which have a direct or significant impact on members of the Greater Dandenong community.

#### Victorian Charter of Human Rights and Responsibilities

Council, Councillors and members of Council staff are a public authority under the *Charter of Human Rights and Responsibilities Act* 2006 and, as such, are all responsible to act in accordance with the *Victorian Charter of Human Rights and Responsibilities* 2006 (the Charter). The Charter is founded on the following principles:

- human rights are essential in a democratic and inclusive society that respects the rule of law, human dignity, equality and freedom;
- human rights belong to all people without discrimination, and the diversity of the people of Victoria enhances our community;
- human rights come with responsibilities and must be exercised in a way that respects the human rights of others;
- human rights have a special importance for the Aboriginal people of Victoria, as descendants of Australia's first people, with their diverse spiritual, social, cultural and economic relationship with their traditional lands and waters.

Given this municipality's diversity and inclusiveness, when developing or preparing a report for Council consideration, report authors are required to ensure their report is consistent with the standards set by the Charter.



#### **Consideration of Climate Change and Sustainability**

One of the overarching governance principles of the *Local Government Act* 2020 is that the economic, social and environmental sustainability of the municipal district, including mitigation and planning for climate change risks, is to be promoted.

In January 2020, this Council joined a growing number of cities around Australia and declared a "Climate and Ecological Emergency" and committed this Council to emergency action on climate change. Council has developed a Climate Change Emergency Strategy and Action Plan 2020-30 to help the City of Greater Dandenong become a resilient, net zero carbon emission city with an active community prepared for the challenges of changing climate.

When developing or preparing a report for Council consideration, report authors are required to consider what impacts their issue has on Council's Declaration on a Climate and Ecological Emergency, Council's Climate Change Emergency Strategy and the requirements of the *Local Government Act* 2020 in relation to the overarching principle on climate change and sustainability.

#### **Related Council Policies, Strategies or Frameworks**

Report authors will consider how their report aligns with existing Council policies, strategies, frameworks or other documents, how they may affect the decision of this report or are relevant to this process.

# >

## **TABLE OF CONTENTS**

1	MEE	TING OPENING8
	1.1	OPENING OF MEETING BY MAYOR8
	1.2	ATTENDANCE8
	1.3	ACKNOWLEDGEMENT OF TRADITIONAL CUSTODIANS OF LAND
	1.4	OFFERING OF PRAYER, REFLECTION OR AFFIRMATION9
	1.5	CONFIRMATION OF MINUTES OF PREVIOUS MEETINGS
	1.6	DISCLOSURES OF INTEREST10
2	OFF	ICERS REPORTS - PART 111
	2.1	DOCUMENTS FOR SEALING11
		2.1.1 Documents for Sealing11
	2.2	DOCUMENTS FOR TABLING13
		2.2.1 Documents for Tabling13
	2.3	ELECTION OF THE DEPUTY MAYOR15
		2.3.1 Election of the Deputy Mayor15
	2.4	STATUTORY PLANNING APPLICATIONS17
		2.4.1 Planning Decisions Issued by Planning Minister's Delegate - October 202317
		2.4.2 Planning Delegated Decisions Issued - October 2023
3	PUB	LIC QUESTION TIME
4	OFF	ICERS REPORTS - PART 232
	4.1	POLICY AND STRATEGY
		4.1.1 Planning Scheme Amendment C246gdan Extension of Keysborough South Development Contributions Plan
	4.2	OTHER
		4.2.1 Draft Minutes of Springvale Community Hub Committee Meeting - 5 October 202387
		4.2.2 Draft Minutes of Multicultural and People Seeking Asylum Committee Meeting - 19 September 2023
		4.2.3 Community Support Grants Program 2023 - Round 2101
		4.2.4 Re-appointment of Director - Dandenong Market Pty Ltd (DMPL)108
		4.2.5 Report on Matters Discussed at Councillor Briefing Sessions and Pre-Council Meetings 111



	4.2.6 List of Registered Correspondence to Mayor and Councillors	115
5	NOTICES OF MOTION	118
	5.1 NOTICE OF MOTION NO. 33 - CONFLICT IN GAZA	118
6	REPORTS FROM COUNCILLORS/DELEGATED MEMBERS AND COUNCIL	
_		
7	URGENT BUSINESS	121
8	CLOSE OF BUSINESS	122

## **1 MEETING OPENING**

## **1.1 OPENING OF MEETING BY MAYOR**

**1.2 ATTENDANCE** 



## **1.3 ACKNOWLEDGEMENT OF TRADITIONAL CUSTODIANS OF LAND**

Those in the Chamber may stand for this item.

We acknowledge the Traditional Custodians of this land, the Bunurong People, and pay respect to their Elders past and present.

We recognise and respect their continuing connections to climate, Culture, Country and waters and we also pay our respect and acknowledge all Aboriginal and Torres Strait Islander peoples and their Elders present here today, in acknowledging their journey.

## 1.4 OFFERING OF PRAYER, REFLECTION OR AFFIRMATION

As part of Council's commitment to recognising the cultural and spiritual diversity of our community, the prayer, reflection or affirmation this evening will be read on behalf of Mrs Roz Blades AM, a member of the Greater Dandenong Interfaith Network.

## 1.5 CONFIRMATION OF MINUTES OF PREVIOUS MEETINGS

Meeting of Council held 13 November 2023.

#### Recommendation

That the Minutes of the Meeting of Council held 13 November 2023 be confirmed.

## **1.6 DISCLOSURES OF INTEREST**

Any interest that a Councillor or staff member has deemed to be significant and has disclosed as either a material or general interest is now considered to be a conflict of interest. Conflict of Interest legislation is detailed in Division 2 – Conflicts of Interest: sections 126, 127, 128, 129 & 130 of the *Local Government Act 2020*. This legislation can be obtained by contacting the Greater Dandenong Governance Unit on 8571 5216 or by accessing the Victorian Legislation and Parliamentary Documents website at <u>www.legislation.vic.gov.au</u>.

If a Councillor discloses any interest in an item discussed at any Council Meeting (whether they attend or not) they must:

- 1. complete a disclosure of interest form prior to the meeting;
- 2. advise the chairperson of the interest immediately before the particular item is considered (if attending the meeting); and
- 3. leave the chamber while the item is being discussed and during any vote taken (if attending the meeting).

The Councillor will be advised to return to the chamber or meeting room immediately after the item has been considered and the vote is complete.



## 2 OFFICERS REPORTS - PART 1

### 2.1 DOCUMENTS FOR SEALING

#### 2.1.1 Documents for Sealing

Responsible Officer:Executive Director Corporate DevelopmentAttachments:Nil

#### **Executive Summary**

- 1. Under the *Local Government Act* 2020, each Council is a body corporate and a legal entity in its own right. Each Council must therefore have a common seal (like any corporate entity) that is an official sanction of that Council. Sealing a document makes it an official document of Council as a corporate body. Documents that require sealing include agreements, contracts, leases or any other contractual or legally binding document that binds Council to another party.
- 2. This report recommends that the listed documents be signed and sealed



#### **Item Summary**

- 3. There are two (2) items being presented to Council's meeting of 27 November 2023 for signing and sealing as follows:
  - a) A letter of recognition to Patricia Roche, Community Strengthening for 30 years of service to the Greater Dandenong City Council; and
  - b) A letter of recognition to Andrea Borg, Community Strengthening for 10 years of service to the Greater Dandenong City Council.

#### Recommendation

That the listed documents be signed and sealed.



## 2.2 DOCUMENTS FOR TABLING

#### 2.2.1 Documents for Tabling

Responsible Officer:	Manager Governance, Legal & Risk
Attachments:	Nil

#### **Executive Summary**

- 1. Council receives various documents such as annual reports and minutes of committee meetings that deal with a variety of issues that are relevant to the City.
- 2. This report recommends that the listed items be received.



#### List of Reports

Author	Title
North Dandenong Neighbourhood House	2022-23 Annual Report

3. A copy of each report is made available at the Council meeting or by contacting the Governance Unit on telephone 8571 5235.

#### Recommendation

That the listed items be received.



## 2.3 ELECTION OF THE DEPUTY MAYOR

#### 2.3.1 Election of the Deputy Mayor

Responsible Officer:Manager GovernanceAttachments:Nil

Council resolved to adjourn this item at its Annual Meeting on 16 November 2023. This item is again tabled for Council's consideration.

#### **Executive Summary**

- 1. Section 20A of the *Local Government Act* 2020 states that an office of Deputy Mayor may be established and it is the practice of Greater Dandenong City Council to elect a Deputy Mayor.
- 2. Council resolved at its Annual meeting on 16 November 2023 the Deputy Mayor be elected for a one year term. Councillors will vote to elect the Deputy Mayor at this meeting.



### Background

- 3. Section 21 of the *Local Government Act* 2020 sets out the roles and powers of the Deputy Mayor.
- 4. The Deputy Mayor must perform the role of the Mayor and may exercise any of the powers of the Mayor if the Mayor is unable, for any reason, to attend a Council Meeting or incapable of performing any duties of the office of Mayor. In the normal course of events, the office of Deputy Mayor becomes vacant at the time and on the day of the next election for the Deputy Mayor. Any Councillor (other than the Mayor) is eligible for election or re-election to the office of Deputy Mayor.
- 5. Section 27 of the *Local Government Act* 2020 outlines the procedures for electing a Deputy Mayor. Council resolved at its Annual meeting on 16 November 2023 the Deputy Mayor be elected for a one year term.
- 6. It is the responsibility of the Mayor (as they have taken the Chair for the Meeting) to call for nominations for the position of Deputy Mayor. In the event that more than one Councillor is nominated for the position of Deputy Mayor for the 2023-2024 deputy mayoral term, then Councillors present at the meeting must vote for one of the candidates by a show of hands.
- 7. The Deputy Mayor must be elected by an absolute majority. Section 25(7) of the Local Government Act 2020 states that absolute majority means the number of Councillors which is greater than half the number of the Councillors of a Council. At Greater Dandenong an absolute majority is therefore six.
- 8. In the event that an absolute majority is not obtained, a recount will be undertaken. If an absolute majority is still not obtained, Council may resolve to adjourn the meeting for a short time to discuss the matter further.
- 9. Section 4.16.12 of Council's Governance Rules provides that if an absolute majority cannot be obtained, the Deputy Mayor will be determined by lot.

#### Recommendation

That Cr\_\_\_\_\_ be elected as Deputy Mayor for the 2023-2024 mayoral term.



## 2.4 STATUTORY PLANNING APPLICATIONS

#### 2.4.1 Planning Decisions Issued by Planning Minister's Delegate - October 2023

Responsible Officer: Attachments: Executive Director City Futures Nil

#### **Executive Summary**

- 1. This report provides Council with an update on the exercise of delegation by Planning Minister's delegate.
- 2. No decisions were reported for the month of October 2023.

#### Recommendation

That the report be noted.



Responsible Officer:	Executive Director City Futures					
Attachments:	1.	Planning Delegated Decisions Issued - October 2023 [ <b>2.4.2.1</b> - 11 pages]				

#### **Executive Summary**

- 1. This report provides Council with an update on the exercise of delegation by Council officers.
- 2. It provides a listing of Town Planning applications that were either decided or closed under delegation or withdrawn by applicants in October 2023.
- 3. It should be noted that where permits and notices of decision to grant permits have been issued, these applications have been assessed as being generally consistent with the Greater Dandenong Planning Scheme and Council's policies.
- 4. Application numbers with a PLA#, PLN#.01 or similar, are applications making amendments to previously approved planning permits.
- 5. The annotation 'SPEAR' (Streamlined Planning through Electronic Applications and Referrals) identifies where an application has been submitted electronically. SPEAR allows users to process planning permits and subdivision applications online.

#### Recommendation

That the items listed in Attachment 1 to this report be received and noted.

#### Planning Delegated Decisions Issued from 01/10/2023 to 31/10/2023

## City of Greater Dandenong

Application ID	Category	VicSmart	Property Address	Applicant Name	Description	Notes	Authority	Decision	Decision Date	Ward
PLA21/0604	PinAppAmd	No	7 Parsons Avenue SPRINGVALE VIC 3171	AIU Group	AMENDMENT TO: Development of the land for seven (7) dwellings (PLN19/0137)	Amend endorsed plans to allow changes to floor plan and facade	Delegate	NOD	02/10/2023	Springvale North
PLA22/0115	PInAppAmd	No	198-206 Perry Road KEYSBOROUGH VIC 3173	J Kiu	AMENDMENT TO: The purpose of construction of Buildings and Works (extensions to existing Place of Worship/Assembly), comprising Library/Meeting Room, Kitchen, Dining, Caretaker's Residence and car park extension, and the removal of native vegetation	Amend endorsed plans to remove library, meeting room and community hall and add 131 car parking spaces	Delegate	AmendPerm	31/10/2023	Keysborough South
PLA23/0053	PinAppAmd	No	16 Curtin Crescent DANDENONG NORTH VIC 3175	Whitnall Designs Pty Ltd	(PLN14/0640) AMENDMENT TO: Development of the land for two (2) dwellings (one double storey dwelling and one single storey dwelling to the rear) PLA21/0614	Amend endorsed plans for new ceiling heights to all levels on both dwellings	Delegate	AmendPerm	24/10/2023	Cleeland
PLA23/0057	PInAppAmd	No	66 Herbert Street DANDENONG VIC 3175	Articulate Town Planning	AMENDMENT TO: Development of the land for seven (7) dwellings (six (6) triple storey dwellings and one (1) double storey dwelling) (PLN21/0456)	Amend permit Condition 11 relating to location of service units	Delegate	AmendPerm	30/10/2023	Cleeland
PLA23/0058	PInAppAmd	No	Building 1 Suite 1/3 Ordish Road DANDENONG SOUTH VIC 3175	Built Pty Ltd	AMENDMENT TO: The display of business identification signage (PLN15/0876)	Amend permit condition 7 to allow illuminated signage	Delegate	AmendPerm	18/10/2023	Dandenong

Application ID	Category	VicSmart	Property Address	Applicant Name	Description	Notes	Authority	Decision	Decision Date	Ward
PLA23/0060	PInAppAmd	No	829 Taylors Road DANDENONG SOUTH VIC 3175	FPI Developments Vic Pty Ltd	AMENDMENT TO: Development of the land for three (3) warehouse buildings, display of business identification and direction signage and reduction in the car parking requirements (PLN22/0357)	Amend planning permit preamble and conditions 1.4, 3 and 40 to allow for construction of an additional warehouse and changes to SMP and signage	Delegate	AmendPerm	30/10/2023	Dandenong
PLA23/0070	PInAppAmd	No	51 Jesson Crescent DANDENONG VIC 3175	R D Carter & Associates Pty Ltd	AMENDMENT TO: Subdivision of the land into two (2) lots (PLN21/0253)	Amend planning permit to remove condition 2 relating to building regulations	Delegate	AmendPerm	25/10/2023	Cleeland
PLA23/0072	PinAppAmd	No	55 Lonsdale Street DANDENONG VIC 3175	Harding Architects Pty Ltd	AMENDMENT TO: Development of the land for alterations and additions to an existing car showroom and the erection and display of internally illuminated business identification signage (PLN20/0519)	Amend endorsed plans to reduce floor area and update signage	Delegate	AmendPerm	26/10/2023	Dandenong
PLA23/0073	PinAppAmd	No	43-63 Princes Highway DANDENONG SOUTH VIC 3175	Alset Australia Sub Tc Pty Ltd	AMENDMENT TO: Development of the land for two (2) warehouses, reduction in car parking requirements, native vegetation removal and alteration of access to a road in a Transport Zone 2 (PLN20/0589)	Amend planning permit to include conditions relating to the protection of tree protection zones and amend plans	Delegate	AmendPerm	25/10/2023	Dandenong
PLA23/0081	PInAppAmd	No	185 Chapel Road KEYSBOROUGH VIC 3173	Taylors Development Strategists Pty Ltd	AMENDMENT TO: The subdivision of the land in stages (PLN18/0556.01)	Amend endorsed plans to incorporate common property for lots 3 and 22 to the front of the site for electrical cables and water metres which includes letter boxes and paving	Delegate	AmendPerm	31/10/2023	Keysborough South
PLA23/0083	PInAppAmd	No	101 Ordish Road DANDENONG SOUTH VIC 3175	AMA Group Solutions Pty Ltd	AMENDMENT TO: Use and development of the land for the purpose of Industry (Motor Repairs) (PLN20/0129)	Amend permit condition 8 to extend the expiry period by 4 years	Delegate	AmendPerm	25/10/2023	Dandenong

Application ID	Category	VicSmart	Property Address	Applicant Name	Description	Notes	Authority	Decision	Decision Date	Ward
PLN21/0251	PinApp	No	76 Keys Road KEYSBOROUGH VIC 3173	Cosmo One Holding Pty Ltd	Development of the land for bulk earthworks	Green Wedge Zone, 22256sqm, earthworks	Delegate	PlanPermit	30/10/2023	Keysborough South
PLN22/0031	PInApp	No	895 Heatherton Road SPRINGVALE VIC 3171	Architekton Ltd	Development of the land for six (6) double-storey dwellings and alter access to a Transport Zone 2	General Residential 1 Zone, 1186sqm	Delegate	NOD	13/10/2023	Springvale Central
PLN22/0081	PinApp	No	2 MacPherson Street DANDENONG VIC 3175	KVT 3 Architects	Development of the land for four (4) double storey dwellings	General Residential 1 Zone, 1026sqm	Delegate	NOD	13/10/2023	Dandenong
PLN22/0270	PinApp	No	32 Raymond Street DANDENONG VIC 3175	Whelan Design	Development of the land for two (2) double storey dwellings on a lot and construction of a front fence exceeding 1.2m in height	General Residential 1 Zone, 671sqm	Delegate	PlanPermit	27/10/2023	Dandenong
PLN22/0273	PinApp	No	2 Hillside Avenue DANDENONG NORTH VIC 3175	S Jovanovic	Development of the land for two (2) double storey dwellings	General Residential 1 Zone, 678sqm	Delegate	PlanPermit	20/10/2023	Cleeland
PLN22/0302	PinApp	No	14 Ingrid Street DANDENONG VIC 3175	A Hamood	Development of one (1) double storey dwelling to the rear of an existing single storey dwelling and alterations to the existing dwelling	General Residential 1 Zone, 552sqm	Delegate	PlanPermit	16/10/2023	Cleeland

Application ID	Category	VicSmart	Property Address	Applicant Name	Description	Notes	Authority	Decision	Decision Date	Ward
PLN22/0383	PinApp	No	6 Rose Avenue DANDENONG NORTH VIC 3175	Architekton Ltd	Development of the land for one (1) double storey dwelling to the rear of an existing single storey dwelling and alterations to the existing dwelling	Neighbourhood Residential 1 Zone, 697sqm	Delegate	NOD	26/10/2023	Noble Park North
PLN22/0434	PinApp	No	63-65 Dandenong Street DANDENONG VIC 3175	A Ventieri	Buildings and Works (Building Extension) and the reduction of the car parking requirement	Industrial 1 Zone, warehouse extension	Delegate	PlanPermit	13/10/2023	Dandenong
PLN22/0440	PInApp	No	Dandenong Market 16-46 Cleeland Street DANDENONG VIC 3175	M Tripodi	Construct buildings and works DECLARED AREA	Comprehensive Development 2 Zone, fixed roof structure	Applicant	Withdrawn	02/10/2023	Cleeland
PLN22/0505	PinApp	No	7 Sleeth Avenue DANDENONG VIC 3175	Vibe Building Design	Development of the land for four (4) double storey dwellings DECLARED AREA	Residential Growth 1 Zone, 1062sqm	Delegate	PlanPermit	16/10/2023	Cleeland
PLN22/0536	PinApp	No	345-353 South Gippsland Highway DANDENONG SOUTH VIC 3175	Texco Construction Pty Ltd	Construction of works (hardstand area)	Commercial 2 Zone, warehouse extension	Delegate	PlanPermit	24/10/2023	Dandenong
PLN22/0571	PinApp	No	17 Callander Road NOBLE PARK VIC 3174	NM Kaur	Development of the land for one (1) double-storey to the rear of an existing dwelling and to construct and carry out works to the existing dwelling	General Residential 1 Zone, 611sqm	Delegate	PlanPermit	20/10/2023	Yarraman

Application ID	Category	VicSmart	Property Address	Applicant Name	Description	Notes	Authority	Decision	Decision Date	Ward
PLN22/0584	PinApp	No	6/10-12 Elliott Road DANDENONG SOUTH VIC 3175	S Kroyherr	Use of the land for materials recycling (car dismantling) and buildings and works (external racking).	Industrial 1 Zone, car dismantling facility and reduction in car parking requirements	Delegate	NOD	30/10/2023	Dandenong
PLN22/0592	PInApp	No	Waterwheel Industries 1/5 Gladstone Road DANDENONG VIC 3175	Stephen D'Andrea Pty Ltd	Use and development of the land for a store	Commercial Development 2 Zone, 1570sqm, store portable office building that are used for construction	Delegate	PlanPermit	20/10/2023	Cleeland
PLN22/0595	PinApp	No	68 Kirkham Road West KEYSBOROUGH VIC 3173	Osprey Plastics Pty Ltd	Use of the land for Materials Recycling and Car Parking variation	Proposal is inconsistent with Section 4 of the Act and fails to meet objectives of Clause 13.07-1S (Community Amenity), Clauses 17.03-2S and 19.03-5S (Waste and Resource Facilities), Clause 21.04-3 (Industrial), Clause 53.14 (Resource Recovery), Clause 52.06-5 (Car Parking), fails to meet purpose of Industrial Zone, presents unacceptable amenity impacts and would not contribute to orderly planning of Clause 65	Delegate	Refusal	13/10/2023	Keysborough
PLN23/0015	PInApp	No	25 St James Avenue SPRINGVALE VIC 3171	Human Habitats Pty Ltd	Development of land for five (5) double storey dwellings and reduction in visitor car parking requirements	General Residential 3 Zone, 691sqm, reduce number of the visitor carspace	Delegate	NOD	13/10/2023	Springvale Central
PLN23/0045	PInApp	No	27 Virginia Street SPRINGVALE VIC 3171	Pillar Building Design Consultants Pty Ltd	The development of the land for three (3) double storey dwellings on the lot	General Residential 3 Zone, 696sqm	Delegate	NOD	31/10/2023	Springvale North

Application ID	Category	VicSmart	Property Address	Applicant Name	Description	Notes	Authority	Decision	Decision Date	Ward
PLN23/0074	PinApp	No	6 Oakdale Court SPRINGVALE VIC 3171	GVK Town Planning	Development of the land for two (2) double storey dwellings	General Residential 1 Zone, 844sqm	Delegate	PlanPermit	31/10/2023	Springvale North
PLN23/0088	PinApp	No	9 Carroll Avenue DANDENONG VIC 3175	Vic Planning & Design Pty Ltd	Development of the land for three (3) double storey dwellings	General Residential 1 Zone, 836sqm	Delegate	PlanPermit	20/10/2023	Cleeland
PLN23/0100	PinApp	No	91-93 Rodeo Drive DANDENONG SOUTH VIC 3175	UrbanArc Planning Pty Ltd	Use of part of the land for Trade Supplies, construction of a warehouse and reduction in the car parking requirements of Clause 52.06	Industrial 1 Zone, 462sqm, development of warehouse and reduction in car parking requirements	Delegate	PlanPermit	10/10/2023	Dandenong
PLN23/0102	PinApp	No	92 Liege Avenue NOBLE PARK VIC 3174	l Ali	Development of the land for three (3) double-storey dwellings	General Residential 1 Zone, 766sqm	Delegate	PlanPermit	27/10/2023	Yarraman
PLN23/0135	PinApp	No	36 Virginia Street SPRINGVALE VIC 3171	S Liyana Arachchige	Development of the land for three (3) double storey dwellings	General Residential 3 Zone, 696sqm	Delegate	PlanPermit	06/10/2023	Springvale North
PLN23/0170	PinApp	No	152-158 Harold Road NOBLE PARK VIC 3174	Refreshing Homes Pty Ltd	Development of buildings and works to construct alterations and additions to the existing place of worship	Neighbourhood Residential 1 Zone, construction of multi-purpose room	Delegate	PlanPermit	10/10/2023	Springvale South

Application ID	Category	VicSmart	Property Address	Applicant Name	Description	Notes	Authority	Decision	Decision Date	Ward
PLN23/0176	PInApp	No	11 Nicole Way DANDENONG SOUTH VIC 3175	Belstow Pty Ltd	Buildings and works (extension to existing building) and the reduction of the bicycle facility requirement	Industrial 1 Zone, 732sqm, addition of first floor and alterations to existing floor plans	Delegate	PlanPermit	18/10/2023	Dandenong
PLN23/0223	PInApp	No	27 Homestead Road BANGHOLME VIC 3175	Southern Planning Consultants	Development of the land for a single dwelling and associated shed and the removal of native vegetation	Green Wedge 1 Zone, 20550sqm, replacement of single dwelling and removal of vegetation	Delegate	PlanPermit	26/10/2023	Keysborough South
PLN23/0224	PinApp	No	111 Foster Street DANDENONG VIC 3175	SMART Town Planning Pty Ltd	To use the land for the sale and consumption of liquor associated with a food and drink premises (restaurant) and a reduction in the car parking requirement DECLARED AREA	Comprehensive Development 2 Zone, 55 patrons	Delegate	PlanPermit	30/10/2023	Dandenong
PLN23/0229	PInApp	No	23 Marconi Drive DANDENONG SOUTH VIC 3175	Performance Design Group Pty Ltd	Use of the land for a contractor's depot, an office and industry, and buildings and works (mezzanine)	Industrial 3 Zone, 466sqm, construction of mezzanine and first floor office	Delegate	PlanPermit	27/10/2023	Dandenong
PLN23/0240	PInApp	No	1-53 Quantum Close DANDENONG SOUTH VIC 3175	GV Signmakers	To display one (1) internally illuminated business identification sky sign	Commercial 2 Zone, single post pylon	Delegate	PlanPermit	24/10/2023	Dandenong
PLN23/0245	PInApp	No	11 Maine Hey Crescent SPRINGVALE VIC 3171	ABS Design & Construction Services	Development of the land for two (2) double storey dwellings	General Residential 3 Zone, 603sqm	Delegate	PlanPermit	23/10/2023	Springvale Central

Application ID	Category	VicSmart	Property Address	Applicant Name	Description	Notes	Authority	Decision	Decision Date	Ward
PLN23/0256	PinApp	No	1/57 King Street DANDENONG VIC 3175	Nobelius Land Surveyors Pty Ltd	Re-subdivision of the land into three (3) lots SPEAR	Residential	Delegate	PlanPermit	26/10/2023	Cleeland
PLN23/0257	PInAppVic	Yes	30-32 Commercial Drive DANDENONG SOUTH VIC 3175	ARB Design	Buildings and Works (Shed) VICSMART	Industrial 1 Zone, 532sqm, construction of shed	Applicant	Withdrawn	18/10/2023	Dandenong
PLN23/0274	PInApp	No	16 Atlantic Drive KEYSBOROUGH VIC 3173	Shukokai Karate Dojos - Keysborough	Use of the land for a Restricted Recreation Facility (Karate)	Industrial 1 Zone, 30 students, karate club	Delegate	PlanPermit	19/10/2023	Keysborough South
PLN23/0280	PinApp	No	305 Lonsdale Street DANDENONG VIC 3175	O Alsharbati	Display of two (2) business identification signs and a reduction in car parking requirements DECLARED AREA	Comprehensive Development 2 Zone, 28 patrons	Delegate	PlanPermit	31/10/2023	Dandenong
PLN23/0285	PInApp	No	104 Fox Drive DANDENONG SOUTH VIC 3175	Hamer Offroad Pty Ltd	Change of Use (Aftermarket Vehicle Parts) and Signage (Internally Illuminated)	No response to further information request	Delegate	Lapsed	03/10/2023	Dandenong
PLN23/0286	PinApp	No	161 Portlink Drive DANDENONG SOUTH VIC 3175	S.M.A.R.T Recycling Pty Ltd	Development of buildings and works in association with the existing Materials Recycling facility, the display of non-illuminated business identification signage and a reduction to the car parking rate under Clause 52.06-5	Industrial 1 Zone, Transport 2 Zone, 5903sqm, development of warehouse and business identification signage	Delegate	PlanPermit	23/10/2023	Dandenong
EANTOS					8				01/11/2023	

Application ID	Category	VicSmart	Property Address	Applicant Name	Description	Notes	Authority	Decision	Decision Date	Ward
PLN23/0287	PinApp	No	6/2 Fiveways Boulevarde KEYSBOROUGH VIC 3173	Return It Pty Ltd	Use of the land for a Transfer Station (Container Deposit)	Commercial 2 Zone	Applicant	Withdrawn	09/10/2023	Keysborough
PLN23/0325	PinApp	No	6 Greenpatch Drive BANGHOLME VIC 3175	ARB Design	Development of the land for an outbuilding and the removal of vegetation	No response to further information request	Delegate	Lapsed	13/10/2023	Keysborough South
PLN23/0353	PInAppVic	Yes	9 Gerard Street DANDENONG VIC 3175	F Sepe, M Tartaglia	Subdivision of the land into two (2) lots SPEAR (VICSMART)	Residential	Delegate	PlanPermit	03/10/2023	Cleeland
PLN23/0367	PInAppVic	Yes	4 Lightwood Road SPRINGVALE VIC 3171	DV Nguyen	Subdivision of the land into five (5) lots SPEAR (VICSMART)	Commercial	Delegate	PlanPermit	24/10/2023	Springvale Central
PLN23/0381	PInAppVic	Yes	137 Greens Road DANDENONG SOUTH VIC 3175	Safety Steel Structures	Development of the land for a shelter and hardstand area VICSMART	Industrial 1 Zone, 184sqm, construction of a roofed cover to provide weather protection for trucks	Delegate	PlanPermit	10/10/2023	Dandenong
PLN23/0383	PInApp	No	71 Jesson Crescent DANDENONG VIC 3175	MG Land Surveyors	Subdivision of the land into two (2) lots SPEAR	Residential	Delegate	PlanPermit	13/10/2023	Cleeland

Application ID	Category	VicSmart	Property Address	Applicant Name	Description	Notes	Authority	Decision	Decision Date	Ward
PLN23/0384	PinApp	No	132 Herbert Street DANDENONG VIC 3175	Cadcon Enterprises Pty Ltd	Subdivision of the land into two (2) lots SPEAR	Residential	Delegate	PlanPermit	20/10/2023	Cleeland
PLN23/0403	PinApp	No	6 Somers Street NOBLE PARK VIC 3174	AMS Pty Ltd	Subdivision of the land into two (2) lots SPEAR	Residential	Delegate	PlanPermit	13/10/2023	Springvale Central
PLN23/0414	PinApp	No	10 Ellt Crescent NOBLE PARK VIC 3174	Global Ace Holdings Pty Ltd	Subdivision of the land into five (5) lots SPEAR	Residential	Delegate	PlanPermit	11/10/2023	Springvale North
PLN23/0415	PinApp	No	13 Kelly Court SPRINGVALE VIC 3171	Linear Land Surveying Pty Ltd	Subdivision of the land into six (6) lots SPEAR	Industrial	Delegate	PlanPermit	25/10/2023	Springvale North
PLN23/0423	PInAppVic	Yes	37 Comber Street NOBLE PARK VIC 3174	Nacha Moore Land Surveyors Pty Ltd	Subdivision of the land into two (2) lots VICSMART	Residential	Delegate	PlanPermit	10/10/2023	Springvale Central
PLN23/0432	PInApp	No	225 Glasscocks Road DANDENONG SOUTH VIC 3175	Insigns Pty Ltd	Display of two (2) internally illuminated business identification signs	Industrial 1 Zone, internally illuminated light boxes	Delegate	PlanPermit	24/10/2023	Dandenong

Application ID	Category	VicSmart	Property Address	Applicant Name	Description	Notes	Authority	Decision	Decision Date	Ward
PLN23/0437	PinApp	No	16 Baldwin Avenue NOBLE PARK VIC 3174	Nobelius Land Surveyors Pty Ltd	Subdivision of the land into three (3) lots SPEAR	Residential	Delegate	PlanPermit	20/10/2023	Noble Park
PLN23/0453	PinApp	No	6/2 Fiveways Boulevarde KEYSBOROUGH VIC 3173	Return It Pty Ltd	Use of the land for a Container Deposit Scheme Centre	Commercial 2 Zone	Delegate	PlanPermit	06/10/2023	Keysborough
PLN23/0458	PInApp	No	6 Gretana Street DANDENONG VIC 3175	VicSurvey	Subdivision of the land into two (2) lots SPEAR	Residential	Delegate	PlanPermit	26/10/2023	Dandenong
PLN23/0463	PInAppVic	Yes	20 Fifth Avenue DANDENONG VIC 3175	Nobelius Land Surveyors Pty Ltd	Subdivision of the land into two (2) lots SPEAR (VICSMART)	Residential	Delegate	PlanPermit	31/10/2023	Yarraman
PLN23/0471	PInApp	No	34-46 Evolution Drive DANDENONG SOUTH VIC 3175	Dynamic Steel Frame	Reduction of the car parking requirements of Clause 52.06-5 in association with Industry	Industrial 1 Zone, reduce number of car parking spaces by 72	Delegate	PlanPermit	27/10/2023	Dandenong

11

#### ATT 2.4.2.1 Planning Delegated Decisions Issued - October 2023

63

## **3 PUBLIC QUESTION TIME**

Question Time at Council meetings provides an opportunity for members of the public in the gallery to address questions to the Councillors, Delegates and/or officers of the Greater Dandenong City Council. Questions must comply with s. 4.5.8 of Council's Governance Rules.

#### **QUESTIONS FROM THE GALLERY**

Questions are limited to a maximum of three (3) questions per individual. Where time constraints deem it likely that not all questions can be answered within the time allowed for Question Time, the Mayor at his/her discretion may determine only the first question may be presented verbally with others deferred to be managed in the same manner as public questions not verbally presented.

Priority will be given to questions that relate to items on the Council Agenda for that meeting. Questions including any preamble should not exceed 300 words.

- a) All such questions must be received in writing on the prescribed form or as provided for on Council's website and at Ordinary meetings of Council. Where there are more than three (3) questions received from any one individual person, the Chief Executive Officer will determine the three (3) questions to be considered at the meeting.
- b) All such questions must clearly note a request to verbally present the question and must be received by the Chief Executive Officer or other person authorised for this purpose by the Chief Executive Officer no later than:
  - i) the commencement time (7.00pm) of the Ordinary meeting if questions are submitted in person; or
  - ii) noon on the day of the Ordinary meeting if questions are submitted by electronic medium.
- c) A question can only be presented to the meeting if the Chairperson and/or Chief Executive Officer has determined that the question:
  - i) does not relate to a matter of the type described in section 3(1) of the *Local Government Act 2020* (confidential information);
  - ii) does not relate to a matter in respect of which Council or a Delegated Committee has no power to act;
  - iii) is not defamatory, indecent, abusive or objectionable in language or substance, and is not asked to embarrass a Councillor, Delegated Member or Council officer; and
  - iv) is not repetitive of a question already asked or answered (whether at the same or an earlier meeting).
- d) If the Chairperson and/or Chief Executive Officer has determined that the question may not be presented to the Council Meeting or Delegated Committee, then the Chairperson and/or Chief Executive Officer:
  - i) must advise the Meeting accordingly; and
  - ii) will make the question available to Councillors or Members upon request.
  - iii) The Chairperson shall call on members of the gallery who have submitted an accepted question to ask their question verbally if they wish.
- e) The Chairperson, Chief Executive Officer or delegate may then direct that question to be answered by a nominated Councillor or member of Council staff.



- f) No debate on, or discussion of, a question or an answer will be permitted other than for the purposes of clarification.
- g) A Councillor, Delegated Committee Member or member of Council staff nominated to answer a question may:
  - i) seek clarification of the question from the person who submitted it;
  - ii) seek the assistance of another person in answering the question; and
  - iii) defer answering the question, so that the answer may be researched and a written response be provided within ten (10) working days following the Meeting (the question thereby being taken on notice).
- h) Question time for verbal presentations is limited in duration to not more than twenty (20) minutes. If it appears likely that this time is to be exceeded then a resolution from Council will be required to extend that time if it is deemed appropriate to complete this item.
- i) The text of each question asked and the response will be recorded in the minutes of the Meeting.



## 4 OFFICERS REPORTS - PART 2

## 4.1 POLICY AND STRATEGY

#### 4.1.1 Planning Scheme Amendment C246gdan Extension of Keysborough South Development Contributions Plan

Responsible Officer:	Executive Director City Futures			
Attachments:	<ol> <li>Amendment C246gdan Explanatory Report Exhibition</li> <li>[4.1.1.1 - 8 pages]</li> </ol>	n		
	<ol> <li>Amendment C246gdan Incorporated Document - Keysborough South Development Contributions Plan</li> </ol>	J		

- Keysborough South Development Contributions Plan July 2023 Exhibition [4.1.1.2 35 pages]
  Amendment C246gdan Instruction Sheet Exhibition
- Amendment C246gdan Instruction Sheet Exhibition
   [4.1.1.3 1 page]
- Amendment C246gdan Schedule 1 to Clause 45.06 Development Contributions Plan Overlay Track Changes [4.1.1.4 - 3 pages]
- 5. Amendment C246gdan Schedule to Clause 72.04 Documents Incorporated in this Planning Scheme Track Changes [**4.1.1.5** - 2 pages]

#### **Executive Summary**

- 1. Planning Scheme Amendment C246gdan proposes to extend the operational time frame of the *Keysborough South Development Contributions Plan (July 2008)* by five (5) years from September 2023 to September 2028.
- 2. The amendment will allow Council to ensure all funds are collected from properties that are yet to be developed and that all funds collected are spent on identified shared infrastructure items.
- 3. This report notes that no submissions were received to the statutory exhibition of Amendment C246gdan.
- 4. This report recommends that Council note that no submissions were received during the statutory exhibition of Amendment C246gdan and resolve to continue the statutory process of the amendment by adopting Amendment C246gdan and seeking approval from the Minister for Planning.



#### Background

- 5. Development Contributions are payments to Council as a result of new development and/or the subdivision of land. Contributions are used to pay for the provision of planned infrastructure needed by the future community.
- Amendment C36 to the *Greater Dandenong Planning Scheme* was adopted by Council at its Ordinary meeting on 25 February 2008. This amendment introduced the *Keysborough South Development Contributions Plan (2008)* (the Keysborough South DCP) and applied Schedule 1 to Clause 45.06 Development Contributions Plan Overlay to Keysborough South for a period of 15 years.
- 7. The Keysborough South DCP sets out the basis for the provision and funding of infrastructure to facilitate Stages 2 and 3 of the Keysborough South residential development. The purpose of the Keysborough South DCP is to provide a fair distribution of costs for works and services, including roads, traffic management works, and community facilities, to allow the proper servicing of the area.
- 8. The Keysborough South precinct has experienced a slower rate of development than anticipated over recent years. This is likely due to recent market conditions, along with the rate at which existing property owners have released properties for redevelopment. As such, the 15-year lifespan of the DCP needs extending.
- 9. Amendment C246gdan proposes to extend the operational lifespan of the *Keysborough South Development Contributions Plan* by five (5) years (from September 2023 to September 2028) to enable Council to ensure all funds are collected from properties that are yet to be developed, and to ensure that all funds collected are spent on identified shared infrastructure within the affected area.

#### Key Points / Issues / Discussion

 Council is proposing to extend the lifespan of the Keysborough South Development Contributions Plan by five (5) years, from September 2023 to September 2028. The extension will apply to land currently affected by the Keysborough South Development Contributions Plan Overlay area.

#### Planning Scheme Amendment C246gdan

- 11. On 31 July 2023 Council submitted the proposed Planning Scheme Amendment c246gdan to the Minister for Planning, requesting the Minister's authorisation to prepare and publicly exhibit the amendment.
- 12. On 15 September 2023 the Minister for Planning gave authorisation to prepare and exhibit Amendment C246gdan.



- 13. Amendment C246gdan (as exhibited) proposes to amend the *Greater Dandenong Planning Scheme* as detailed in the Explanatory Report (at Attachment 1) by:
  - a. Amending Schedule 1 to Clause 45.06 Development Contributions Plan Overlay to update the title and identify the amended date of the *Keysborough South Development Contributions Plan* (at attachment 4);
  - b. Amending the Schedule to Clause 72.04 Documents Incorporated in this Planning Scheme to update the title and identify the amended date of the *Keysborough South Development Contributions Plan* (at attachment 5); and
  - c. Making the following changes to the Incorporated Document *Keysborough South Development Contributions Plan, July 2008* (at attachment 2):
    - i. Extend the lifespan of the Development Contributions Plan by 5 years to September 2028.
    - ii. Amend the name of the Incorporated Document to *Keysborough South Development Contributions Plan (amended July 2023).*
- 14. The amendment does not propose to make any changes to the calculations informing the existing *Keysborough South Development Contributions Plan, July 2008* or the subsequent contributions required. Nor does the amendment propose to make changes to any maps in the *Greater Dandenong Planning Scheme*.
- 15. Amendment C246gdan assists in providing for the equitable collection of funds, for the fair and orderly use and development of land, and provision of infrastructure for the benefit of the community. The amendment implements objectives (a), (c), (e), (f) and (g) at Section 4(1) of the *Planning and Environment Act, 1987*. This has been outlined in the Explanatory Report at Attachment 1.

#### Planning Scheme Amendment Process

- 16. Section 23 of the *Planning and Environment Act, 1987* governs the process for a planning authority to progress a planning scheme amendment.
- 17. After considering any submissions which request a change to the amendment, the planning authority (Council) has the option to:
  - a. Change the amendment in the manner requested; or
  - b. Refer the submission to a panel appointed by the Minister for Planning; or
  - c. Abandon the amendment or part of the amendment.
- 18. In this instance, no submissions were received. As such, there are no unresolved submissions for Council or a Planning Panel to consider.
- 19. It is therefore considered appropriate for Council to adopt the amendment as exhibited and to directly seek approval from the Minister for Planning in its exhibited form.

#### Effect on Statutory Planning Applications

20. Planning permit applications will continue to be assessed against the current provisions of the *Greater Dandenong Planning Scheme*. The amendment will maintain the current application of Schedule 1 to Clause 45.06 and enable the Keysborough South DCP to continue to be implemented.



#### **Financial Implications**

- 21. The budgetary implications of this Planning Scheme Amendment are accommodated within existing operational budgets.
- 22. The amendment will enable the remaining development contributions from the Keysborough South DCP to be collected by Council. These contributions will fund infrastructure within the affected area.

#### **Community and Stakeholder Consultation**

- 23. In accordance with the requirements of the *Planning and Environment Act 1987*, Amendment C246gdan was placed on public exhibition for a period of 4 weeks from 3 October 2023 to 6 November 2023.
- 24. Notice of the amendment was given by way of:
  - a. Formal notice in the local newspaper (Dandenong Journal) and Government Gazette;
  - b. Letters to Prescribed Ministers;
  - c. Letters to relevant Authorities;
  - d. Notice and explanatory material on Council's website; and
  - e. Explanatory folders at all Council Customer Service Centres.
- 25. It is noted that no submissions were received in response to the statutory exhibition of the Amendment and no objections were received from the relevant authorities.

#### Links to the Community Vision and Council Plan

- 26. This report is consistent with the following principles in the Community Vision 2040:
  - Sustainable environment by creating a balance between development and the environment through improved drainage and stormwater management, maintenance of road surfaces, access to high quality open space, and convenient access to community facilities.
- 27. This report is consistent with the following strategic objectives from the Council Plan 2021-25:
  - A city of accessible, vibrant centres and neighbourhoods.
  - A Council that demonstrates leadership and a commitment to investing in the community.



#### Legislative and Policy Obligations

- 28. This report has considered Council's legislative and policy obligations (where applicable) as outlined in the Report Considerations section detailed in the front of this Agenda. The applicable obligations considered and applied are:
  - a. The Overarching Governance Principles of the Local Government Act 2020: Amendment C246gdan is governed by Section 23 of the Planning and Environment Act 1987 which administers the process for a planning authority (Council to progress a planning scheme amendment). All relevant Sections of the Planning and Environment Act 1987 have been adhered to in preparation of Amendment C246gdan and this report, including the through the statutory exhibition of the Amendment to the community.
  - b. The *Gender Equality Act 2020:* Council's Diversity, Access and Equity Policy and the Gender Equality Act 2020 have been considered in the preparation of this report but are not relevant to its content. The content (of this report) is purely administrative in its nature and does not have the potential to influence broader social norms and gender roles.
  - c. *Victorian Charter of Human Rights and Responsibilities 2006:* All matters relevant to the Victorian Human Rights Charter have been considered in the preparation of this report and are consistent with the standards set by the Charter, particularly in relations to privacy and the ability to take part in public life.
  - d. Climate Change and Sustainability: One of the overarching governance principles of the *Local Government Act 2020* is that the economic, social and environmental sustainability of the municipal district, including planning for climate change risks, is to be promoted. Council's Declaration on a Climate and Ecological Emergency, Council's Climate Change Emergency Strategy 2020-30 and the requirements of the Act have been considered in the preparation of this report. This amendment gives effect to the ongoing implementation of the Keysborough South DCP. The DCP was designed to provide fair distribution of cost for works and services, including roads, traffic management works, and community facilities, to allow the proper servicing of the area, ensuring the financial sustainability of the municipal district is maintained. The Keysborough South DCP will continue to contribute to the social and environmental sustainability of the Keysborough South area by ensuring convenient access to high quality community facilities, and the ongoing management and maintenance of drainage and road surfaces to minimise harm to the environment.

#### Conclusion

- 29. Greater Dandenong Planning Scheme Amendment C246gdan will ensure the continued fair and equitable collection of funds by Council by continuing to implement the Keysborough South DCP.
- 30. Council exhibited the Amendment in accordance with the statutory process of the *Planning and Environment Act, 1987.* No submissions were received.
- 31. No changes are proposed to the amendment as a result of exhibition.
- 32. It is considered appropriate for Council to adopt Planning Scheme Amendment C246gdan and to request the Minister for Planning approve the amendment.



# Recommendation

That Council:

- 1. notes that no submissions were received in response to the statutory exhibition of Amendment C246gdan (Keysborough South Development Contributions Plan Extension) to the Greater Dandenong Planning Scheme;
- 2. adopts Amendment C246gdan to the Greater Dandenong Planning Scheme in accordance with Section 29(1) of the Planning and Environment Act 1987, as exhibited; and
- 3. forwards the documentation for Amendment C246gdan to the Minister for Planning for approval in accordance with Section 31(1) of the Planning and Environment Act 1987.

Planning and Environment Act 1987

# GREATER DANDENONG PLANNING SCHEME

# AMENDMENT C246gdan

# EXPLANATORY REPORT

# **Overview**

The amendment proposes to extend the timeframe of the existing *Keysborough South Development Contributions Plan, July 2008* which enables the fair and equitable collection of funds by the council.

The amendment:

- Amends Schedule 1 to Clause 45.06 Development Contributions Plan Overlay
- Amends the Schedule to Clause 72.04 Documents Incorporated in this Planning Scheme
- Makes the following changes to the Incorporated Document *Keysborough South Development Contributions Plan, July 2008*:
  - o Extends the timeframe of the Development Contributions Plan to September 2028.
  - Amend the name of the Incorporated Document to *Keysborough South Development Contributions Plan (amended July 2023)*

The amendment does not propose to make any changes to the calculations informing the existing *Keysborough South Development Contributions Plan, July 2008* or the subsequent contributions required. Nor does the amendment propose to make changes to any maps in the planning scheme.

#### Where you may inspect this amendment

The amendment can be inspected free of charge at the City of Greater Dandenong website at <u>www.greaterdandenong.vic.gov.au</u>

or

The amendment is available for public inspection, free of charge, during office hours at the following places:

Greater Dandenong Civic Centre 225 Lonsdale Street, Dandenong

The amendment can also be inspected free of charge at the Department of Transport and Planning website at <a href="http://www.planning.vic.gov.au/public-inspection">http://www.planning.vic.gov.au/public-inspection</a> or by contacting the office on 1800 789 386 to arrange a time to view the amendment documentation.

#### Submissions

Any person may make a submission to the planning authority about the amendment. Submissions about the amendment must be received by 6 November 2023.

A submission must be sent to:

council@cgd.vic.gov.au Or

Strategic Planning Amendment C246gdan City of Greater Dandenong PO Box 200 DANDENONG VIC 3175

OFFICIAL

### Panel hearing dates

In accordance with clause 4(2) of Ministerial Direction No.15 the following panel hearing dates have been set for this amendment:

- directions hearing: To commence week of 22 January 2024
- panel hearing: To commence week of 12 February 2024

# **Details of the amendment**

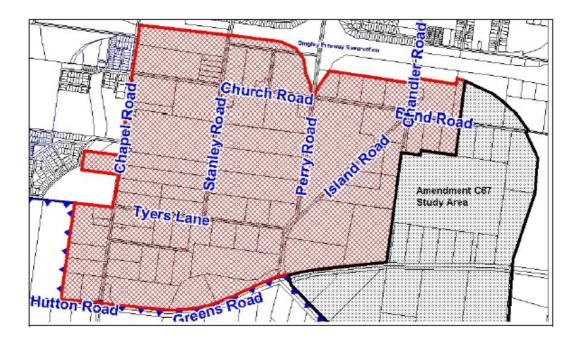
#### Who is the planning authority?

This amendment has been prepared by the City of Greater Dandenong which is the planning authority for this amendment.

The amendment has been made at the request of the City of Greater Dandenong.

#### Land affected by the amendment

The amendment applies to land in the Keysborough South Development Contribution Plan (DCP) Overlay area, shown in Figure 1, generally bounded by Chapel Road, or the west boundary of the western lots fronting Chapel Road, Hutton Road and Greens Road to the south, the extension of the alignment of Chandler Road south to Greens Road and the eastern boundary of lots on the north and south of Bend Road to the east, and Dandenong Bypass to the north. Figure 1 Map of land affected by the amendment:



#### What the amendment does

The amendment proposes to extend the timeframe of the existing *Keysborough South Development Contributions Plan, July 2008* which enables the fair and equitable collection of funds by the council.

The proposed amendment:

- Amends Schedule 1 to Clause 45.06 Development Contributions Plan Overlay
- Amends the Schedule to Clause 72.04 Documents Incorporated in this Planning Scheme
- Makes the following changes to the Incorporated Document *Keysborough South Development Contributions Plan, July 2008*:
  - o Extends the timeframe of the Development Contributions Plan to September 2028.
  - Amend the name of the Incorporated Document to *Keysborough South Development Contributions Plan (amended July 2023)*

The amendment does not propose to make any changes to the calculations informing the existing

*Keysborough South Development Contributions Plan, July 2008* or the subsequent contributions required. Nor does the amendment propose to make changes to any maps in the planning scheme.

#### Strategic assessment of the amendment

#### Why is the amendment required?

The amendment is required to extend the operational timeframe of the DCP from 2023 to 2028 by implementing the revised *Keysborough South Development Contributions Plan* (amended July 2023). The Keysborough South precinct has experienced a slower rate of development than anticipated due to the recent economic and market conditions, along with the rate at which existing property owners have released properties for redevelopment. Increasing the operational timeframe of the DCP will accommodate the changing economic climate and allow the council to expend funds collected to date.

No other changes to the Greater Dandenong Planning Scheme are required.

#### How does the amendment implement the objectives of planning in Victoria?

The amendment proposes to extend the expiry date of the DCP to ensure all funds are collected from properties that are yet to be redeveloped, and to ensure that all funds collected are spent on identified shared infrastructure required within the affected area. This assists in providing for the equitable collection of funds, for the fair and orderly use and development of land and provision of infrastructure for the benefit of the community. The amendment implements objectives (a), (c), (e), (f) and (g) at section 4(1) of the Planning and Environment Act 1987 (the Act).

#### How does the amendment address any environmental, social and economic effects?

#### Environmental

The amendment is not considered to have any adverse environmental effects as it only seeks to extend the expiry date of the existing DCP.

#### <u>Social</u>

The amendment will have positive social impacts for the community as it will allow infrastructure for the community to be funded and delivered in a fair manner. The amendment will also ensure the proper servicing of the area and enable the delivery of infrastructure such as roads, traffic management works, drainage, open space and community facilities.

#### **Economic**

The amendment will have positive economic effects by ensuring that development costs for shared infrastructure are equitably realised. It is also considered that the amendment supports the economic development of the municipality as it will allow the council adequate time to recoup and allocate funds to deliver all infrastructure items in the DCP.

#### Does the amendment address relevant bushfire risk?

The amendment meets bushfire policy in Clause 13.02 of the Greater Dandenong Planning Scheme as it will not create or increase the risk of life, property, community infrastructure and the natural environment from bushfire due to the technical / administrative nature of this amendment.

# Does the amendment comply with the requirements of any Minister's Direction applicable to the amendment?

The amendment complies with and has been prepared in accordance with the following Ministerial Directions under Section 7(5) of the Act:

# OFFICIAL

- Ministerial Direction on the Form and Content of Planning Schemes and the Ministerial Direction Strategic Assessment of Amendments.
- Ministerial Direction on the Preparation and Content of Development Contributions Plans

# How does the amendment support or implement the Planning Policy Framework and any adopted State policy?

The amendment supports the State Planning Policy Framework by facilitating appropriate economic development in the municipality. In addition, the amendment supports and implements several objectives in the Planning Policy Framework including at:

- Clause 11 Settlement.
  - 11.01-1S The amendment supports the objective to provide for growth in population and development of facilities and services across a regional or sub-regional network.
  - 11.02-3S the amendment supports the objective to manage the sequence of development in areas of growth so that services are available from early in the life of new communities and strategy to require new development to make a financial contribution to the provision of infrastructure such as community facilities, public transport and roads.
- Clause 19.03-1S Development and infrastructure contributions plans the amendment supports the objective to facilitate the timely provision of planned infrastructure to communities through the preparation and implementation of development contributions plans and infrastructure contributions plans and the strategy to collect development contributions on the basis of approved development and infrastructure contributions plans.

The amendment does not propose any changes to the Local Planning Policy Framework.

# How does the amendment support or implement the Local Planning Policy Framework, and specifically the Municipal Strategic Statement?

The amendment supports and implements several objectives and strategies within the Local Planning Policy Framework and Municipal Strategic Statement. The amendment broadly supports the vision set out at Clause 21.03 by delivering good quality infrastructure for the community.

Specifically, the amendment supports objectives and strategies at Clause 21.07 including the objective to ensure new developments meet the cost of infrastructure and strategy to identify the requirements of infrastructure (land, works and facilities) and put in place funding arrangements with reference to:

- The type and capacity of infrastructure already in place.
- Accepted standards of infrastructure provision.
- The need to improve local air quality and the quality and management of storm water run-off

The amendment does not seek to change the Local Planning Policy Framework or Municipal Strategic Statement.

#### Does the amendment make proper use of the Victoria Planning Provisions?

The amendment makes proper use of the Victorian Planning Provisions (VPP) by amending the existing incorporated document and overlay schedule. The amendment ensures the appropriate management of Greater Dandenong's Development Contribution Plans through the extension of the DCP Overlay for a reasonable time based on the recent economic climate.

#### How does the amendment address the views of any relevant agency?

The amendment was requested and has been prepared by City of Greater Dandenong who is the

OFFICIAL

collecting and development agency for the DCP. It is not expected this amendment will impact any external agencies.

#### Does the amendment address relevant requirements of the Transport Integration Act 2010?

The provisions of the Transport Integration Act 2010 are not applicable to this amendment.

#### **Resource and administrative costs**

# What impact will the new planning provisions have on the resource and administrative costs of the responsible authority?

The amendment will enable the council to recoup outstanding funds and deliver outstanding infrastructure items from the *Keysborough Development Contributions Plan, July 2008*.

It is not expected that the amendment will have an impact on planning staff resources, the number of planning applications received or the council's ability to consider applications within the prescribed time.

#### Planning and Environment Act 1987

#### **GREATER DANDENONG PLANNING SCHEME**

## Notice of the preparation of an amendment to a planning scheme

#### Amendment C246gdan

#### Overview

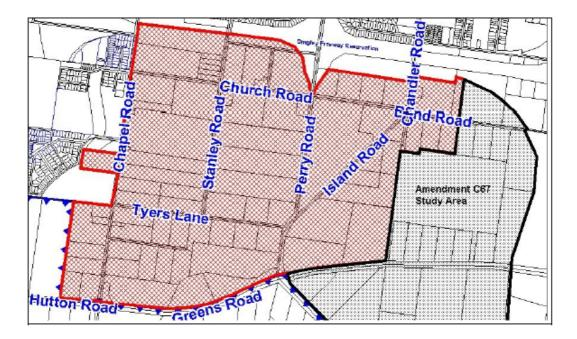
The amendment proposes to extend the timeframe of the existing *Keysborough South Development Contributions Plan, July 2008* which enables the fair and equitable collection of funds by Council through amending the Incorporated Document *Keysborough South Development Contributions Plan, July 2008*. Land affected by the amendment is land within the Keysborough South DCP Overlay area.

For further details, refer to the explanatory report about the amendment.

#### Details of the amendment

The City of Greater Dandenong planning authority has prepared Amendment C246gdan to the Greater Dandenong Planning Scheme.

The land affected by the amendment is land in the Keysborough South Development Contribution Plan (DCP) Overlay area, shown in Figure 1, generally bounded by Chapel Road, or the west boundary of the western lots fronting Chapel Road, Hutton Road and Greens Road to the south, the extension of the alignment of Chandler Road south to Greens Road and the eastern boundary of lots on the north and south of Bend Road to the east, and Dandenong Bypass to the north. Figure 1 Map of land affected by the amendment:



The amendment proposes to extend the timeframe of the existing *Keysborough South Development Contributions Plan, July 2008* which enables the fair and equitable collection of funds by Council. The amendment:

• Amends Schedule 1 to Clause 45.06 Development Contributions Plan Overlay

OFFICIAL

- Amends the Schedule to Clause 72.04 Documents Incorporated in this Planning Scheme
- Makes the following changes to the Incorporated Document *Keysborough South Development Contributions Plan, July 2008*:
  - o Extends the timeframe of the Development Contributions Plan to September 2028.
  - Amend the name of the Incorporated Document to Keysborough South Development Contributions Plan (amended July 2023)

The amendment does not propose to make any changes to the calculations informing the existing *Keysborough South Development Contributions Plan, July 2008* or the subsequent contributions required. Nor does the amendment propose to make changes to any maps in the planning scheme.

You may inspect the amendment, any documents that support the amendment and the explanatory report about the amendment, free of charge, at:

- the City of Greater Dandenong website at <u>www.greaterdandenong.vic.gov.au</u>
- during office hours, at the office of the planning authority, City of Greater Dandenong, 225 Lonsdale Street, Dandenong
- at the Department of Transport and Planning website <u>http://www.planning.vic.gov.au/public-inspection</u> or by contacting 1800 789 386 to arrange a time to view the amendment documentation.

Any person may make a submission to the planning authority about the amendment. Submissions must be made in writing giving the submitter's name and contact address, clearly stating the grounds on which the amendment is supported or opposed and indicating what changes (if any) the submitter wishes to make.

Name and contact details of submitters are required for the planning authority to consider submissions and to notify such persons of the opportunity to attend planning authority meetings and any public hearing held to consider submissions.

The closing date for submissions is 6 November 2023. A submission must be sent to:

<u>council@cgd.vic.gov.au</u> Or

Strategic Planning Amendment C246gdan City of Greater Dandenong PO Box 200 DANDENONG VIC 3175

The planning authority must make a copy of every submission available at its office and/or its website for any person to inspect free of charge until the end of the two months after the amendment comes into operation or lapses.

MR JODY BOSMAN Director City Planning, Design and Amenity Greater Dandenong City Council

OFFICIAL

ATT 4.1.1.2 Amendment C246gdan Incorporated Document - Keysborough South Development Contributions Plan July 2023 Exhibition



140 William Street Melbourne Vic 3000 PO Box 4301 Melbourne Vic 3001 Australia DX 147 Melbourne Tel +61 3 9274 5000 Fax +61 3 9274 5111 www.dlaphillipsfox.com

# KEYSBOROUGH SOUTH DEVELOPMENT CONTRIBUTIONS PLAN

31 July 2008

**Amended July 2023** 

DLA Phillips Fox is a member of DLA Piper Group, an alliance of independent legal practices. It is a separate and distinct legal entity.

DLA Phillips Fox offices are located in Adelaide Auckland Brisbane Canberra Melbourne Perth Sydney and Wellington.

ALW01 / 117446141



# **Table of contents**

Introduction	
Content of Development Contributions Plan	
Development Infrastructure Levy	
Community Infrastructure Levy	
Programming and Construction of Works	3
Indexation of DCP costs and the Development Infrastructure Levy and Community	
Infrastructure Levy	4
Keysborough South Development Contributions Plan	4
Keysborough South Development Area	
Demand Units	4
Proposed Development	5
Rate of Development	6
Staging	6
Payment of Contributions	6
Credits	7
Permit conditions for the payment of the Development Infrastructure Levy and	
Community Infrastructure Levy (Infrastructure Levy) to be included in any planning	
permit	
Requirements where no planning permit is required	
Reporting and Accounting for Contributions	
Term of this DCP	9
Physical Infrastructure and Community Services	40
Physical Infrastructure and Community Services	10
Roadworks	10
Roadworks Internal Roadworks	<b>10</b> 11
Roadworks	<b> 10</b> 11 11
Roadworks Internal Roadworks Table 1 Internal roadworks costs for stages 2 and 3 External and Internal Traffic Management Works	<b> 10</b> 11 11 12
Roadworks Internal Roadworks Table 1 Internal roadworks costs for stages 2 and 3 External and Internal Traffic Management Works Table 2 Costs for internal traffic management works	<b> 10</b> 11 11 12 13
Roadworks Internal Roadworks Table 1 Internal roadworks costs for stages 2 and 3 External and Internal Traffic Management Works Table 2 Costs for internal traffic management works Table 3 Costs for external traffic management works	<b> 10</b> 11 11 12 13 14
Roadworks Internal Roadworks Table 1 Internal roadworks costs for stages 2 and 3 External and Internal Traffic Management Works Table 2 Costs for internal traffic management works Table 3 Costs for external traffic management works Community and Sporting Facilities	10 11 12 13 14 15
Roadworks Internal Roadworks Table 1 Internal roadworks costs for stages 2 and 3 External and Internal Traffic Management Works Table 2 Costs for internal traffic management works Table 3 Costs for external traffic management works Table 3 Costs for external traffic management works Nature of Community and Sporting Facilities	<b>10</b> 11 12 13 13 14 <b>15</b>
Roadworks         Internal Roadworks         Table 1 Internal roadworks costs for stages 2 and 3         External and Internal Traffic Management Works         Table 2 Costs for internal traffic management works         Table 3 Costs for external traffic management works         Community and Sporting Facilities         Nature of Community and Sporting Facilities         Sporting Facilities	10 11 12 13 13 14 15 15
Roadworks         Internal Roadworks         Table 1 Internal roadworks costs for stages 2 and 3         External and Internal Traffic Management Works         Table 2 Costs for internal traffic management works         Table 3 Costs for external traffic management works         Community and Sporting Facilities         Nature of Community and Sporting Facilities         Apportionment of costs	10 11 12 13 13 14 15 15 16
Roadworks         Internal Roadworks         Table 1 Internal roadworks costs for stages 2 and 3         External and Internal Traffic Management Works         Table 2 Costs for internal traffic management works         Table 3 Costs for external traffic management works         Community and Sporting Facilities         Nature of Community and Sporting Facilities         Sporting Facilities         Apportionment of costs         Timing	10 11 12 13 13 14 15 15 16 16
Roadworks         Internal Roadworks         Table 1 Internal roadworks costs for stages 2 and 3.         External and Internal Traffic Management Works         Table 2 Costs for internal traffic management works         Table 3 Costs for external traffic management works         Community and Sporting Facilities         Nature of Community and Sporting Facilities         Sporting Facilities         Apportionment of costs         Timing         Table 4 Costs for community and sporting facilities	10 11 12 13 14 15 15 16 16 17
Roadworks         Internal Roadworks         Table 1 Internal roadworks costs for stages 2 and 3         External and Internal Traffic Management Works         Table 2 Costs for internal traffic management works         Table 3 Costs for external traffic management works         Community and Sporting Facilities         Nature of Community and Sporting Facilities         Sporting Facilities         Apportionment of costs         Timing	10 11 12 13 14 15 15 16 16 17
Roadworks         Internal Roadworks         Table 1 Internal roadworks costs for stages 2 and 3.         External and Internal Traffic Management Works         Table 2 Costs for internal traffic management works         Table 3 Costs for external traffic management works         Table 3 Costs for external traffic management works         Community and Sporting Facilities         Nature of Community and Sporting Facilities         Sporting Facilities         Apportionment of costs         Timing         Table 4 Costs for community and sporting facilities         Open Space and Drainage, and DCP costs contribution         Summary of Development Contributions	<b>10</b> 11 11 12 13 13 13 14 15 15 16 16 17 17 17
Roadworks         Internal Roadworks         Table 1 Internal roadworks costs for stages 2 and 3.         External and Internal Traffic Management Works         Table 2 Costs for internal traffic management works         Table 3 Costs for external traffic management works         Table 3 Costs for external traffic management works         Community and Sporting Facilities         Nature of Community and Sporting Facilities         Sporting Facilities         Apportionment of costs         Timing         Table 4 Costs for community and sporting facilities         Open Space and Drainage, and DCP costs contribution         Summary of Development Contributions         Table 5 Infrastructure costs and contributions	10 11 11 12 13 14 15 15 15 16 16 17 17 17 19
Roadworks         Internal Roadworks         Table 1 Internal roadworks costs for stages 2 and 3         External and Internal Traffic Management Works         Table 2 Costs for internal traffic management works         Table 3 Costs for external traffic management works         Community and Sporting Facilities         Nature of Community and Sporting Facilities         Sporting Facilities         Apportionment of costs         Timing         Table 4 Costs for community and sporting facilities         Open Space and Drainage, and DCP costs contribution         Summary of Development Contributions         DCP Contribution Costs	10 11 11 12 13 13 14 15 15 15 16 16 16 17 17 17 19 19 
Roadworks         Internal Roadworks         Table 1 Internal roadworks costs for stages 2 and 3.         External and Internal Traffic Management Works         Table 2 Costs for internal traffic management works         Table 3 Costs for external traffic management works         Table 3 Costs for external traffic management works         Community and Sporting Facilities         Nature of Community and Sporting Facilities         Sporting Facilities         Apportionment of costs         Timing         Table 4 Costs for community and sporting facilities         Open Space and Drainage, and DCP costs contribution         Summary of Development Contributions         Table 5 Infrastructure costs and contributions	10 11 11 12 13 13 14 15 15 15 16 16 16 17 17 17 19 19 
Roadworks         Internal Roadworks         Table 1 Internal roadworks costs for stages 2 and 3         External and Internal Traffic Management Works         Table 2 Costs for internal traffic management works         Table 3 Costs for external traffic management works         Community and Sporting Facilities         Nature of Community and Sporting Facilities         Sporting Facilities         Apportionment of costs         Timing         Table 4 Costs for community and sporting facilities         Open Space and Drainage, and DCP costs contribution         Summary of Development Contributions         DCP Contribution Costs	10 11 11 12 13 13 14 15 15 15 16 16 16 17 17 17 19 19 
Roadworks         Internal Roadworks         Table 1 Internal roadworks costs for stages 2 and 3         External and Internal Traffic Management Works         Table 2 Costs for internal traffic management works         Table 3 Costs for external traffic management works         Community and Sporting Facilities         Nature of Community and Sporting Facilities         Sporting Facilities         Apportionment of costs         Timing         Table 4 Costs for community and sporting facilities         Open Space and Drainage, and DCP costs contribution         Summary of Development Contributions         DCP Contribution Costs	10 11 11 12 13 13 13 13 15 15 16 16 17 17 17 19 30 30

<sup>117446141 \ 0450052 \</sup> ALW01

DLA PHILLIPS FOX KEYSBOROUGH SOUTH DEVELOPMENT CONTRIBUTION Roadworks costs for stages 2 and 3 provided by Greater Dandenong City Councer	
Schedule 2	25
Road Hierarchy Plan	25
Schedule 3	27
Cross Sections for Higher Order Internal Roads	27
Schedule 4	
List of Community Groups Land	
Schedule 5	
Indexation of Infrastructure Costs for all infrastructure items other than land	

Version	Date	Approved
Original	31 July 2008	Amendment C36 (25 September 2008)
Amended	18 July 2023	Amendment C246gdan (XX MONTH 2023)

<sup>117446141 \ 0450052 \</sup> ALW01

# Introduction

This Development Contribution Plan (DCP) sets out the basis for the provision and funding of infrastructure to facilitate stages 2 and 3 of the Keysborough South residential development.

The purpose of this DCP is to provide a fair distribution of costs for works and services, including roads, traffic management works, and community facilities, to allow the proper servicing of the area.

Landowners within the DCP area are required to contribute in relation to:

- arterial roadworks (both internal and external to the development area)
- traffic management works
- drainage and retarding basins
- open space and open space improvements
- community facilities.

Because it is considered unlikely that land used for religious, recreational and educational purposes as at the date of the introduction of this DCP will be developed, this DCP assumes land used for the

- Isik College Primary School,
- the St Stephen Serbian Orthodox Church;
- the Vietnamese Community Centre and Church;
- Uniting Church, Chapel Road;
- Parkmore Soccer Club; and.
- Iand to be developed by the Department of Education for a primary school;

(**the Community Groups Land**) will not be developed.<sup>1</sup> However if in the future this land is subdivided, the Council must collect a development contribution from the owner of the Community Groups Land when the landowner develops that land in a manner that would otherwise be caught by this DCP.

<sup>&</sup>lt;sup>1</sup>Refer to Schedule 4 for a full list of the Community Groups Land.

<sup>117446141 \ 0450052 \</sup> ALW01

This DCP provides the framework for the provision of contributions to the cost of works and services. Such a contribution will be provided by either carrying out the works and services or by providing a financial contribution at the discretion of Council<sup>2</sup>.

The provision of open space and drainage will be provided outside the framework of this DCP.

Drainage charges necessary to fund drainage schemes for the development area are established by Melbourne Water. Funds are collected through the use of drainage levies in accordance with provisions under the Water Act 1989.

The acquisition of school sites is funded by the Education Department directly from State Government funds.

### **Content of Development Contributions Plan**

Section 46K of the *Planning and Environment Act* 1987 sets out the requirements for a Development Contributions Plan. These include:

- The area to which the Development Contributions Plan applies should be clearly identified, with a map of the geographical area and the infrastructure to be provided.
- The Development Contributions Plan should indicate the type of development, whether residential, commercial, industrial or other.
- An indication should be provided of the profile of the population expected to settle in the area including the identification of any specific needs.
- The Development Contributions Plan should provide estimates of the rate of development and numbers of households likely to locate in the area over time.
- The scope of any existing relevant infrastructure should be documented.
- All new infrastructure and services required should be documented including:
  - The detail of development infrastructure. For example roads, traffic control, public open space, drainage works and land for community facilities.
  - The detail of community infrastructure items (including maternal and child health centres, pre-school and day care facilities, community halls and other leisure, recreational and cultural facilities.
- Details of the expected catchment and capacity of the infrastructure to be provided.
- The timing of infrastructure related to the expected staging and extent of development.

<sup>&</sup>lt;sup>2</sup> The circumstances where it is accepted practice for Council to accept works in kind are set out at page 3.

<sup>117446141 \ 0450052 \</sup> ALW01

Money collected by the local council in accordance with the Development Contributions Plan must be held on trust and may only be used for the purpose for which it has been collected in accordance with the provisions of the *Planning & Environment Act* 1987 (Part 3B, section 46Q(1A)).

There are two types of levies imposed by this DCP. They are:

- Development Infrastructure Levy; and
- Community Infrastructure Levy.

# **Development Infrastructure Levy**

The Development Infrastructure Levy is charged for all infrastructure except for that infrastructure which is community infrastructure. The Development Infrastructure Levy will be made in respect of roads, public open space improvements and earthworks for the construction of additional playing fields at Tatterson Park. The balance of the levies are in respect of the Community Infrastructure identified below<sup>3</sup>.

# Community Infrastructure Levy

Payments for services and facilities not covered by a Development Infrastructure Levy are collected using the Community Infrastructure Levy. This levy will cover the construction of community facilities which in this case will include the Neighbourhood Centre (**Community Infrastructure**).

Payment of this levy occurs at the issue of the Building Permit and the maximum levy is set (as at June 2007) at \$900 per dwelling.

# **Programming and Construction of Works**

The programming of works to be funded under a development contributions plan is normally done as part of the plan itself. Often the timing of works will be triggered by the completion of a certain number of lots in the development. This is because the construction of lots is used as a measure of demand.

The primary obligation is the payment of the levies set under the Development Contributions Plan. Council may accept works in kind where this is appropriate. It is accepted practice for contributions to be made as works in kind where the land owner is undertaking other works and there is requirement for the works set out in the Development Contributions Plan to be done (eg roadworks triggered by the subdivision being undertaken). Therefore, if a particular land owner has a requirement under this DCP for roadworks or drainage works on or adjacent to their property, those works may, with Council agreement, be carried out by the land owner as part of the subdivision works and a credit is recognised under this DCP for the cost of those works. This allows some flexibility in the timing and provision of works and achieves the efficiency of having works carried out in conjunction with the subdivision works on the land. This approach is generally satisfactory provided that essential infrastructure is able to be provided in accordance with the timeframe set out in the DCP.

3

<sup>&</sup>lt;sup>3</sup> The time at which Development Infrastructure Levies must be paid will be set out in permit conditions as outlined at pages 7-8.

<sup>117446141 \ 0450052 \</sup> ALW01

# Indexation of DCP costs and the Development Infrastructure Levy and Community Infrastructure Levy

DCP costs and the Development Infrastructure Levy and Community Infrastructure Levy (and costs ascribed to the carrying out of works under this DCP) will be indexed to take into account the increased cost of providing those works, and acquiring land. The indexation formulae are set out in Schedule 5.

# Keysborough South Development Contributions Plan

This DCP should be read in conjunction with the provisions of the Greater Dandenong Planning Scheme. This DCP provides the details to support the Development Infrastructure Levy and Community Infrastructure Levy required to be paid in respect of the development of the defined Keysborough South Area.

#### Keysborough South Development Area

This DCP applies to the area generally bounded by Chapel Road, or the west boundary of lots fronting Chapel Road, to the west, Hutton Road and Greens Road to the south, the extension of the alignment of Chandler Road south to Greens Road and the eastern boundary of lots on the north and south of Bend Road to the east, and the south boundary of the Dingley Freeway reservation on the north. The area is bounded by the thick continuous black line as shown in Figure 1 below.

The total area is 245.4ha (net of existing roads).

Area reclaimed from disused Island Road - 1.8ha.

Public open space and drainage reserves - 41.2ha.

New East-West road - 2.1ha.

Community Groups land - 18.421ha.

The net developable area is approximately 185.479ha.

It is expected that if the Community Groups Land is not developed, the area will yield approximately 2,225 households. These households are expected to be largely second and third home buyers - predominately young families with pre-school, primary school and secondary school aged children.

#### **Demand Units**

This DCP establishes amounts to be paid by each landowner as a Development Infrastructure Levy on the basis of each hectare of the net developable area. That is the demand unit is a hectare of the net developable area.

The Community Infrastructure Levy is paid on a per dwelling lot basis.

If land is developed for accommodation which is not subdivided into lots, the Community Infrastructure Levy is imposed in respect of each dwelling within the development.

<sup>117446141 \ 0450052 \</sup> ALW01



Figure 1 Development Area

The land is currently used for a mix of animal boarding, institutional, intensive farming and similar rural fringe pursuits and has a fragmented land ownership pattern. The existing road network is in poor condition and a number of existing Crown roads are not constructed.

Hutton Road and Greens Road have been recently duplicated to a four lane divided configuration with traffic lights at the intersections with Chapel Road and Perry Road.

# **Proposed Development**

The area is proposed to be developed for residential purposes with a possible site for a primary school in the area and a new neighbourhood activity centre proposed for the corner of Chapel Road and Hutton Road.

Owing to the poor drainage characteristics of the area an extensive drainage scheme is to be implemented which will be integrated with the public open space system.

Open space and drainage areas are to be provided in accordance with clause 52.01 of the Greater Dandenong Planning Scheme which requires a 20% contribution to open space. In this case it is proposed to provide 16.7% of the overall area as drainage reserves and open space. In addition, Council requires a cash-in-lieu contribution of 3.3% (which is to be used for development of Tatterson Park or land within the DCP area or a combination of both), bringing the total contribution to 20% of the value of the land.

<sup>117446141 \ 0450052 \</sup> ALW01

Under this DCP, Council also requires a further payment of \$250,000 per hectare for the improvement of public open space above the high water mark of the Melbourne Water Lineal Drainage and Retarding Basin Reserves (**Melbourne Water Reserves**). Melbourne Water will improve that portion of the Melbourne Water Reserves below the high water mark. Council or land owners will develop public open space outside the Melbourne Water Reserves, and that portion of the Melbourne Water Reserves above the high water mark (**the DCP Contribution Public Open Space Areas**). This cash contribution is to be collected under this DCP.

Melbourne Water will implement a separate drainage levy to recoup the cost of improving that portion of the Melbourne Water Reserves below the high water mark.

It is proposed by the City of Greater Dandenong that a community centre incorporating infant welfare, pre-school and childcare will be provided preferably within the DCP area. Tatterson Park will also provide major active and passive recreation facilities. Contributions from within the development will assist in the provision of community infrastructure within the DCP area.

#### **Rate of Development**

Development is expected to occur over a period of between 5 and 15 years. The annual lot take-up rate is expected (and assumed for the purposes of this DCP) to be between 200 and 400 lots. This rate is dependent on general economic and market conditions and the rate at which existing property owners release properties for redevelopment.

#### Staging

The development is expected to be staged with regard to the orderly provision of infrastructure and existing constraints, including the dog boarding and chicken farm buffers. However, where infrastructure can be provided by landowners in advance of the staging identified, development may occur.

# **Payment of Contributions**

Payment of development contributions is to be made in cash to the Greater Dandenong Council. Greater Dandenong Council is the Collecting Agency for the purposes of this DCP. Council, at its discretion, may consider accepting works or land in lieu of cash contributions<sup>4</sup>. Unless this DCP otherwise provides, where the value of works undertaken exceeds the value of the contribution required, Council is not required to reimburse the difference to the landowner (or the person undertaking those works).

Unless otherwise agreed by the Council, payment of a Development Infrastructure Levy is to be made prior to the issue of the Statement of Compliance for the subdivision of the land and payment of the Community Infrastructure Levy is to be made concurrently with the issue of the Building Permit for the dwelling. The due date for payment of the Community Infrastructure Levy is the date of issue of the Building Permit for a dwelling on the lot.

<sup>&</sup>lt;sup>4</sup> The circumstances where it is accepted practice for Council to accept works in kind are set out at page 3.

<sup>117446141 \ 0450052 \</sup> ALW01

#### Credits

If a landowner undertakes works in accordance with an agreement with Council and the cost to the landowner in undertaking those works is less than the cost ascribed to those works in this DCP, then the landowner will obtain a credit equal to the cost actually incurred in carrying out those works (**At Cost Credit**) provided in any event that the credit must not exceed the amount ascribed to those works in this DCP<sup>5</sup>.

A landowner will not be entitled to a credit to the extent that the cost of the works exceeds the cost ascribed to them in this DCP, or if the Council has not agreed to the landowner undertaking the works in lieu of making a cash contribution.

If Council has agreed to the landowner carrying out works in lieu and a landowner is entitled to a credit then:

- If the landowner undertakes works which exceed the works which relate to the land the landowner is developing and the landowner is obliged to undertake under this DCP (**Excess Works**), then the landowner will be entitled to a credit for the Excess Works, equal to the cost ascribed to the Excess Works in this DCP. The credit will apply against the landowner's obligations under this DCP and the landowner will be entitled to receive a cash payment or credit, at the option of landowner.
- If the landowner obtains an At Cost Credit then the landowner which undertook those works will be entitled to receive a cash payment, to the extent of the difference between the At Cost Credit credit and the cost ascribed to those works in this DCP. However, the cash payment:
  - will only be made at the end of the term of this DCP, and from any excess DCP funds;
  - will be paid to the landowner which undertook the relevant works;
  - will be indexed in accordance with the formula in Schedule 5 of this DCP from the date the At Cost Credit was obtained to the date the cash payment is made.

# Permit conditions for the payment of the Development Infrastructure Levy and Community Infrastructure Levy (Infrastructure Levy) to be included in any planning permit

The Council must impose the following conditions on a planning permit as relevant:

# For subdivision of residential land and subdivision of land for residential purposes

An infrastructure levy must be paid to the Responsible Authority in accordance with the provisions of the approved Development Contributions Plan for the land within the following

<sup>&</sup>lt;sup>5</sup> The cost ascribed to those works in this DCP is indexed in accordance with Schedule 5 of this DCP.

<sup>117446141 \ 0450052 \</sup> ALW01

specified time, namely after certification of the relevant plan of subdivision but not more than 21 days prior to the issue of a Statement of Compliance in respect of that plan.

- Where the subdivision is to be developed in stages the infrastructure levy for the stage to be developed only may be paid to the Responsible Authority within 21 days prior to the issue of a Statement of Compliance in respect of that stage provided that a Schedule of Development Contributions is submitted with each stage of the plan of subdivision. This Schedule must show the amount of the development contributions payable for each stage and value of the contributions in respect of prior stages to the satisfaction of the Responsible Authority.
- If Council agrees to works in lieu of the payment of the infrastructure levy, the land owner must enter into an agreement under section 173 of the Planning and Environment Act in respect of the proposed works in lieu.

#### For development of land for residential purposes where no subdivision is proposed.

- Provided an infrastructure levy has not already been paid in respect of the land, an infrastructure levy must be paid to the responsible authority in accordance with the provisions of the approved Development Contributions Plan for each demand unit proposed to be developed for accommodation, residential or like purposes prior to the commencement of any development.
- If Council agrees to works in lieu of the payment of the infrastructure levy, the land owner must enter into an agreement under section 173 of the Planning and Environment Act in respect of the proposed works in lieu.

### The development of land for commercial or industrial purposes

- An infrastructure levy must be paid to the Responsible Authority in accordance with the provisions of the approved Development Contributions Plan for each hectare of net developable area proposed to be developed for commercial purposes (whether of mixed use or not) prior to the commencement of any development.
- If Council agrees to works in lieu of the payment of the infrastructure levy, the land owner must enter into an agreement under section 173 of the Planning and Environment Act in respect of the proposed works in lieu.

#### Requirements where no planning permit is required

The land may only be used and developed subject to the following requirements being met:

- Unless some other arrangement has been agreed to by Council in a section 173 agreement, prior to the commencement of any development, an infrastructure levy must be paid to the Responsible Authority in accordance with the provisions of this approved Development Contribution Plan for the land.
- If Council agrees to works in lieu of the payment of the infrastructure levy, the land owner must enter into an agreement under section 173 of the <u>Planning and</u> <u>Environment Act</u> 1987 in respect of the proposed works in lieu.

117446141 \ 0450052 \ ALW01

## **Reporting and Accounting for Contributions**

The City of Greater Dandenong will provide for regular monitoring, reporting and review of the monies received and expended in accordance with this DCP through a separate set of audited financial statements.

Unexpended funds must be dealt with in accordance with section 46Q of the Planning and Environment Act 1987 and the provisions of this DCP.

#### Term of this DCP

This DCP will operate for a period of 15 20 years from the original approval date of this DCP.

## **Physical Infrastructure and Community Services**

# Roadworks

•

Roadworks to be funded include:

- Internal roads which will provide the main connections within the development area and will be shared between all developments (listed in Table 1 Internal roadworks costs for stages 2 and 3). Some internal roads will carry traffic from outside the development area. This is reflected in the proportion of costs attributable to the development for those roads. A number of the roads currently exist as two-lane two-way roads. This capacity serves both existing demand within the DCP area and through traffic. The costs of <u>upgrading</u> for the new development are to be borne entirely by the development given that the existing reservations and existing pavement represent the notional 'contribution' for demand outside the DCP area.
- Internal traffic management works consisting of roundabouts (listed in Table 2 Costs for internal traffic management works).
- External traffic management works outside the development area which are justified on the basis of increased traffic numbers and the impact of that traffic on nearby intersections (listed in Table **2 Costs** for **internal traffic management works**).

# Internal Roadworks

# Table 1 Internal roadworks costs for stages 2 and 3<sup>6</sup>

# (Detail in Schedules 1, 2 and 3)

- land acquisition - contribution Perry Road (20-22.8m reservation, 9.4m paven Chapel Road (20-22.8m reservation, 9.4m paven Stanley Road (16.5m reservation, 7.5m paven Chandler Road (22.8m reservation, 13.8m pavement) Church Road (22.8m reservation, 13.8m pavement) Tyres Lane (16.5m reservation, 7.5m paven Total		Cost (\$)	Proportion of costs attributable to development	Total cost attributable to development (\$)					
``		9,494.366 5,641,900 3,852,466	development           9,494.366         100 %         9,494           5,641,900         3,852,466						
Perry Road (20-22.8m reservation, 9.4m pave		2,410,639 100 % 2,41							
	d (20.4- , 13.3m       9,494.360         3,852,460       3,852,460         8m       2,410,639         vavement)       2,371,689         vavement)       2,371,689         vavement)       3,852,460         8m       2,410,639         vavement)       3,447,620         im       2,371,689         vavement)       2,549,459         vavement)       2,549,459         vavement)       2,549,459         vavement)       2,549,459         vavement)       2,549,459         vavement)       2,549,459	100%	3,447,626						
Stanley Road (16.5m reservation, 7.5m pave	ement)	2,371,681	100 %	2,371,681					
Chandler Road (22.8m reservation, 13.8m pavement)	1	744,061	100 %	744,061					
Church Road (22.8m reservation, 13.8m pavement)		4,898,489	100 %	4,898,489					
Tyres Lane (16.5m reservation, 7.5m pave	ement)	2,549,455	100 %	2,549,455					
Total		\$25,916,317		\$25,916,317					
	Developa	ble area	185.479 ha						
	Contributi	ion per hectare	\$139,726.43						

11

<sup>&</sup>lt;sup>6</sup> Internal roadworks costs for Stages 2 and 3 are to be indexed in accordance with the formula contained in Schedule 5.

<sup>117446141 \ 0450052 \</sup> ALW01

	Contribution per lot (12/ha) (provided for illustrative purposes only, the rates in the DCP tables included in the planning scheme are the per hectare rates)	\$11,643.87	
Development Agency	Greater Dandenong City Council		

<sup>1</sup> Based on figures provided by Greater Dandenong City Council in June 2007, including valuation and acquisition costs, and a 30% contingency.

# External and Internal Traffic Management Works

External and internal traffic management works consist of:

- Construction of roundabouts at Chapel Rd & East West Main Rd; Perry Rd & East West Main Rd; Chapel Road & Church Rd; and Perry Road & Church Rd as described in Table 2 Costs for internal traffic management works below.
- Intersection works as described in Table 2 Costs for internal traffic management works below.

In addition to the works outlined above, there will be a requirement for 16 bus stops of which 8 will be with shelters at a cost of \$20,000 each, and eight will be stops without shelters at a cost of \$2,000 each, producing a total cost of \$176,000.

# Apportionment of cost

The costs for internal and external traffic management works attributable to development which results in additional residential lots is outlined in Tables 2 and 3 below.

Internal Traffic Management Wo	rks		
Item	Cost	Proportion of costs attributable to development (%)	Total (\$)
Roundabouts			
Chapel Rd & East West Main Rd	\$231,500	100%	\$231,500
Perry Rd & East West Main Rd	\$463,000	100%	\$463,000
Chapel Rd & Church Rd	\$231,500	100%	\$231,500
Perry Rd & Church Rd	\$370,400	100%	\$370,400
Chapel Rd & Homeleigh Rd	\$150,000	100%	\$150,000
Bus stops			
16 bus stops (8 with shelters)	\$176,000	100%	\$176,000
Total			\$1,622,400
	Developable area	185.479 ha	
	Contribution per hectare	\$8,747.09	
	Contribution per lot (12/ha) (provided for illustrative purposes only, the rates in the DCP tables included in the planning scheme are the per hectare rates)	\$728.93	
Development Agency	Greater Dandenong City Cou	ncil	

# Table 2 Costs for internal traffic management works<sup>7</sup>

<sup>&</sup>lt;sup>7</sup> Internal traffic management costs are to be indexed in accordance with the formula contained in Schedule 5.

<sup>117446141 \ 0450052 \</sup> ALW01

	-						
Intersection	Description of Works	of Works Proportion of Costs attributable to development (%)					
Cheltenham Rd /Chapel Rd     Additional right turn lane from Chapel Rd east into Cheltenham Rd     100%							
	(southbound) with 50 metres storage lane on northern approach and 140m	100%	\$420,000				
Total		100%	\$920,000 <sup>2</sup>				
	Development area	185.479 ha					
	Contribution per hectare	\$4,960.13					
	(provided for illustrative purposes only, the rates in the DCP tables included in the planning scheme	\$413.35					
Development Agency	VicRoads						

 $^{\rm 2}$  Based on figures provided by VicRoads in March 2006.

<sup>&</sup>lt;sup>8</sup> External traffic management works costs are to be indexed in accordance with the formula contained in Schedule 5.

<sup>117446141 \ 0450052 \</sup> ALW01

# **Community and Sporting Facilities**

Major community and sporting facilities for this area are being provided on Tatterson Park as part of Council's Masterplan for the area. Stages 2 and 3, the area covered by this DCP, will contribute a proportion of the costs for these facilities. In addition, a Community Centre will be provided preferably within the DCP area.

# **Nature of Community and Sporting Facilities**

The Community and Sporting facilities will comprise:

- A Neighbourhood Centre.
- The upgrade of sporting facilities.
- An infant welfare centre.
- A pre-school.
- A child minding centre.

These facilities will be funded partly by a Development Infrastructure Levy and partly by a Community Infrastructure Levy. Construction of the Neighbourhood Centre will need to be funded from the Community Infrastructure Levy. Based on the rate current at the time of this DCP the maximum available as a Community Infrastructure Levy is \$2,002,500 (2225 dwellings at \$900 each).

The Council also proposes a multi-purpose Community Centre to be provided within the DCP area so as to serve the DCP area and Stage 1 to the west of Chandler Road. This will also be funded from the Community Infrastructure Levy. The Council also proposes to operate the infant welfare centre, pre-school and child minding centre.

It is considered that the population of the Keysborough South residential area will require the facilities to be provided. Council has indicated that the use of the facilities by people outside the Keysborough South area will be minimal and as such the full cost of the provision of these services are attributable to the residentially developed area of Stages 1, 2 & 3 (i.e. the previously developed area to the west of Chandler Road and the DCP area). The costs have been apportioned on the basis of 66% to Stages 2 & 3.

All of the above facilities are considered by Council to be needed by the developing community and will be provided by the Council and other authorities from moneys collected or other sources, as the community grows.

# **Sporting Facilities**

Contributions will be provided to upgrade the sporting facilities at Tatterson Park. The facilities include three playing fields with shared changing rooms.

The costs are being shared between stage 1 (already developed) and stages 2 and 3 (the area of this plan).

<sup>117446141 \ 0450052 \</sup> ALW01

#### Apportionment of costs

The costs for the community facilities attributable on a per hectare basis for the development which results in additional residential lots is set out in Table 4 Costs for community and sporting facilities below.

The net developable area is the figure used for the purpose of calculating the contributions. As a guide to the cost per lot, a net density of 12 lots per hectare of developing the land has been adopted.

# Timing

All development infrastructure levies payable under this DCP are payable in accordance with the mandatory permit conditions set out in this DCP.

Communi	ity and	Sporting Fac	ilities							
Item		Construction Cost (\$)		Portion of cost attributable to development	Amount to be p Contributions	Amount to be paid for by Council				
Naighbourb					Development Infrastructure Levy	Community Infrastructu re Levy				
Neighbourhood Centre Playing Fields Infrastructure Infant Welfare Centre		burhood 1,135,748 Nil				66%		749,594	Nil	
								1,249,281		Nil
		176,666 Nil		66%	116,600		Nil			
Kindergart	en	671,331	Nil	66%	443,079		Nil			
Child Care Centre		908,568	Nil	66%	599,655		Nil			
Total		4,785,163		66%	2,408,615	749,594				
	Develo	opable area		185.479ha						
	Contri	ntribution per hectare			12,985.92					
Neighbourhood         Centre         Playing Fields         Infrastructure         Infant Welfare         Centre         Kindergarten         Child Care         Centre         Total         Dev         Con         Murr         deve	Contri	bution per lot (1	2/ha)		\$1,082.16	\$336.90				
		er of residential opment (12/ha)	lots in	2,225						
	Develo	opment Agency	,	Gre	eater Dandenor	ng City Coun	cil			

## Table 4 Costs for community and sporting facilities<sup>9</sup>

Figures adjusted to December 2007 quarter.

# Open Space and Drainage, and DCP Cost Contribution

Open space and drainage areas are to be provided in accordance with the Greater Dandenong Planning Scheme and Melbourne Water requirements.

<sup>&</sup>lt;sup>9</sup> Costs for community and sporting facilities are to be indexed in accordance with the formula contained in Schedule 5.

<sup>117446141 \ 0450052 \</sup> ALW01

Clause 52.01 of the Greater Dandenong Planning Scheme requires a 20% open space contribution. Council has determined that on an individual site basis an average of 16.7% of the area of each lot is to be set aside for open space and drainage. The public open space comprises 9.7% as the Melbourne Water Reserves and 7% other public open space. Of the 9.7% of land that is Melbourne Water Reserves, approximately 3.5% is below the high water mark, and approximately 6.2% is above the high water mark. So 13.2% of the DCP area land (7% of other public open space and 6.2% of Melbourne Water Reserves above the high water mark) are the DCP Contribution Public Open Space Areas. A further 3.3% of the site value is to be provided as cash-in-lieu to fund works in Tatterson Park or on land within the DCP area or a combination of both.

Council also requires the DCP Contribution Public Open Space Areas to be landscaped and developed with improvements as part of the developer's obligations. This means the DCP Contribution Public Open Space Areas are to be landscaped and developed with appropriate equipment and street furniture either by the developer or by Council. The cost of improving the DCP Contribution Public Open Space Areas is set at \$250,000 per hectare of the DCP Contribution Public Open Space Areas. The total amount (DCP Contribution Public Open Space Areas. The total amount (DCP Contribution Public Open Space Areas hectares x \$250,000) is to be collected as part of the Development Infrastructure Levy through this DCP and is additional to the requirement to provide 20% public open space as outlined above.

If, as part of agreed works in lieu, a landowner undertakes improvements to a DCP Contribution Public Open Space Area in accordance with plans and specifications first approved by Council, then the landowner will be entitled to a credit as against the landowner's obligations to pay levies under this DCP<sup>10</sup>.

Melbourne Water will provide for drainage and water retention works within the Melbourne Water Reserves through application of its drainage scheme for the area. Melbourne Water's responsibility extends to the high water mark. However, the Melbourne Water Reserves also have a role in contributing to the open space within the Keysborough South area. Council will take responsibility for maintenance of land within the Melbourne Water Reserves which is above the high water mark.

The Panel appointed to consider Amendment C36 to the Dandenong Planning Scheme recommended that this DCP include the cost of preparing this DCP and the Council has agreed that this DCP also recoup the cost to the proponents in the strategic planning associated with Amendment C36 to the Scheme, (**DCP Cost Contribution**). The total DCP Cost Contribution is \$585,000 (comprising \$60,000 of Council expenses and \$525,000 of Intrapac expenses which includes background studies, the amendment process and panel hearing including preparation of this DCP). This is to be collected as part of the Development Infrastructure Levy through this DCP. The Council will collect the DCP Cost Contribution and reimburse any moneys so collected to the proponent for Amendment C36 which has and will meet the DCP Cost Contribution, Intrapac Projects Pty Ltd (**Intrapac**) or as directed by Intrapac<sup>11</sup>.

<sup>&</sup>lt;sup>10</sup> The basis on which a developer obtains a credit is set out at page 7.

<sup>&</sup>lt;sup>11</sup> The owner of land which Intrapac or an entity related to Intrapac develops, will not be required to make a DCP Cost Contribution

<sup>117446141 \ 0450052 \</sup> ALW01

# **Summary of Development Contributions**

Table 5 Infrastructure costs and contributions sets out the development contributions payable for the Keysborough South area. The table shows the cost of both physical and community infrastructure and the contribution (in current dollar terms) on a per hectare and a per lot basis.

## Table 5 Infrastructure costs and contributions

	Total Cost to DCP Area	Contribution per hectare	Contribution per lot (12 lots per hectare)	Collecting Agency
DCP Areahectare\$\$Roadworks\$Internal Roadworks\$25,916,317Internal Roadworks\$1,622,400Internal traffic works\$1,622,400(Roundabouts)\$1,622,400External traffic works\$920,000(Roundabouts)\$28,458,717Total\$28,458,717Sporting infrastructure(Development Infrastructure Levy proportion) plus:(Development Infrastructure Levy proportion)(Development Infrastructure Levy proportion)Public Open Space (\$250,000 per ha of DCP Contribution Public Open Space, (a total of 32.6 hectares).\$88,150,000DCP Cost Contribution\$585,000\$3,154.00	\$	\$		
Roadworks				
Internal Roadworks	\$25,916,317	\$139,726.43		Greater Dandenong City Council
	\$1,622,400	\$8,747.09		Greater Dandenong City Council
External traffic works	\$920,000	\$4,960.13		VicRoads
Total	Total Cost to DCP AreaContribution per hectareContribution per lot (12 lots per hectare)Collecting Agency\$\$\$\$Roadworks mal Roadworks\$25,916,317\$139,726.43Greater Dandenong City Councilal traffic works (Roundabouts)\$1,622,400\$8,747.09Greater Dandenong 			
Internal traffic works (Roundabouts) External traffic works Total Community & Sporting infrastructure Public Open Space Improvements (\$250,000 per ha of DCP Contribution	(Development Infrastructure Levy proportion) plus: <b>\$749,594</b> (Community Infrastructure Levy	(Development Infrastructure	(Community Infrastructure	5
Total Cost to DCP AreaContribution per hectareContribution per lot (12 lots per hectare)Collecting Agency\$\$\$\$Roadworks\$25,916,317\$139,726.43Greater Dandenong City CouncilGreater Dandenong City CouncilInternal Roadworks\$25,916,317\$139,726.43Greater Dandenong City CouncilInternal traffic works (Roundabouts)\$1,622,400\$8,747.09Greater Dandenong City CouncilExternal traffic works Sporting infrastructure\$28,458,717\$153,433.65Greater Dandenong City CouncilCommunity & Sporting infrastructure\$24,408,614\$12,985.92\$336.90Greater Dandenong City Council(Community infrastructure\$749,594\$16,22,400\$43,940.29Greater Dandenong City CouncilPublic Open Space (a total of 32.6 hectares).\$8,150,000\$43,940.29Greater Dandenong City CouncilDCP Cost Contribution\$585,000\$3,154.00Greater Dandenong City Council				
	\$585,000	\$3,154.00		
DCP Areahectarelot (12 lots per hectare)Agency\$\$\$\$Roadworks\$\$Internal Roadworks\$25,916,317\$139,726.43Greater Dandenong City CouncilInternal traffic works\$1,622,400\$8,747.09Greater Dandenong City CouncilInternal traffic works\$1,622,400\$4,960.13VicRoadsExternal traffic works\$920,000\$4,960.13VicRoadsCommunity & Sporting infrastructure\$28,458,717\$153,433.65Greater Dandenong City CouncilCommunity & (Development Infrastructure Lewy proportion)\$162,985.92\$336.90Greater Dandenong City CouncilWblic Open Space (gromunity (\$250,000 per ha of DCP Contribution\$8,150,000\$43,940.29Greater Dandenong City CouncilPublic Open Space, (a total of 32.6 hectares).\$88,150,000\$3,154.00Greater Dandenong City CouncilDCP Cost Contribution\$585,000\$3,154.00Infrastructure Lewy proportion)Infrastructure				

<sup>117446141 \ 0450052 \</sup> ALW01

19

# SCHEDULE 1 TO THE DEVELOPMENT CONTRIBUTIONS PLAN OVERLAY

Shown on the planning scheme map as DCPO1

#### KEYSBOROUGH SOUTH DEVELOPMENT CONTRIBUTIONS PLAN

 1.0
 Area covered by this development contributions plan is the area delineated in the planning scheme map identifying the Development Contributions Overlay

 --/-/2008
 Schedule 1.

#### 2.0 Summary of costs\*

<sup>--/--/2008</sup> 

Facility	Total cost \$	Time of provision	Actual cost contribution attributable to development \$	Proportion of cost attributable to development %
Internal Road works	25,916,317	Years 5 to 10	25,916,317	100
Internal traffic management works	1,622,400	Years 5 to 10	1,622,400	100
External traffic management works	920,000	Years 1 to 15	920,000	100
Neighbourhood Centre	1,135,748	Years 5 to 10	749,594	66
Other community facilities	1,756,565	Years 1 to 10	1,159,333	66
Playing fields	1,892,850	Years 1 to 15	1,249,281	66
Public Open Space improvements	8,150,000	Years 1 to 15	8,150,000	100
DCP preparation costs	585,000	Years 1 to 5	585,000	100
TOTAL	41,978,880		40,351,925	

\*To be indexed in accordance with the formula contained in the Development Contribution Plan

#### 3.0

#### Summary of contributions\*

--/--/2008

FACILITY         Internal Road         works         Internal traffic         management         works         External traffic         management         works         Neighbourhood         Centre         Other         Community         Infrastructure         and playing         fields         Public Open         Space		LEVIES PA	YABLE BY	THE DEVE	LOPMENT			
	Develop Infrastru			nunity ructure	All infrastru			
	residential	non- residential	residential	non- residential	residential	non- residentia		
	139,726.43				139,726.43			
management	8,747.09				8,747.09			
management	4,960.13				4,960.13			
Neighbourhood			336.90		336.90			
Centre			per lot		per lot			
Community Infrastructure and playing		12,985.92			12,985.92			
Public Open		43,940.29			43,940.29			
Space improvements								
DCP preparation costs		3,154.00				3,154.00		
TOTAL		213,513.86			336.90			
		per ha			per lot			

\*To be indexed in accordance with the formula contained in the Development Contribution Plan

All Levies are per hectare of developable land unless otherwise stated

#### Land or development excluded from development contributions plan

**4.0** 

Exemptions from payment of development contributions apply in the following circumstances:

- Construction of a building or the construction or carrying out of works specified in Clause 62.02.
- Subdivisions specified in Clause 62.04.
- Construction of a building or the construction or carrying out of works to reinstate the pre-existing standard of buildings damaged or destroyed.
- Construction of a building or the construction or carrying out of works or subdivision by or on behalf of Greater Dandenong City Council that implements infrastructure funded by Keysborough South Development Contribution Plan, February 2008.
- Construction of a building or the construction or carrying out of works or subdivision (save for subdivision for residential development purposes) by or on behalf of, and for the specific purpose of, the institutions listed below and on the land listed below:
  - Isik College Primary School, 139 Chapel Road, Keysborough
  - St. Stephen Serbian Orthodox Church, 115 Church Road, Keysborough
  - Vietnamese Community Centre and Church, 225 Hutton road, Keysborough
  - Former Uniting Church, 176, Chapel Road, Keysborough
  - Parkmore Soccer Club, 185 Chapel Road, Keysborough
  - Primary School, Department of Education (Not determined at the date of the DCP)

Note: This schedule sets out a summary of the costs and contributions prescribed in the development contributions plan. Refer to the incorporated development contributions plan for full details.



Schedule1

Roadworks costs for stages 2 and 3 provided by Greater Dandenong City Council

117446141 \ 0450052 \ ALW01

#### ATT 4.1.1.2 Amendment C246gdan Incorporated Document - Keysborough South Development Contributions Plan July 2023 Exhibition



#### KEYSBOROUGH SOUTH DEVELOPMENT CONTRIBUTIONS PLAN

KEYSBOROUGH SOUTH DEVEL DEVELOPMENT CONTRIBUTION Updated on 29 October 2007																				REFI	RENCE "	C"		
Opdated on 29 October 2007	Roa	d Clas	ssification	Cor	nnector L-1	1	s	econdary Ar	f	:	Secondary A	rt	Α	ccess St		Connect	or L-2		Con	nector L-2		Ac	cess St	1
	Proposed carriageway V				13.3		-	9.4			9.4			7.5		13.8				13.8			7.5	1
	Existing Typ. I				0			6.6			7			4.6		5.7				4.2				1
		Ro	ad Length		1150			1140			1800			1100		250	)			1600			1020	1
				Nev	w E-W Road			Perry Road		Ċ	Chapel Road		s	tanley Road		Chanc	ller Road		С	hurch Road			Tyres Lane	*
Item Description	n Rate	Unit	t Quantity		Amount	Quantity		Amount	Quantity	r	Amount	Quanti	ty	Amount	Quantity		Amount	Quantity	/	Amount	Quantity		Amoun	
ND ACQUISITION																								
Land Acquisition			1		\$5,641,900	0		-	0			0			0			0			0			
SUB TOTAL (Land Acquisition)					\$5,641,900		\$	-		\$	-		\$	-		\$	-		\$					
ſ	Ι		I		I			I			1									1				
SIGN AND MANAGEMENT FEE (Rate applied			ŕ												1				1.					-
Design costs	7%		1	\$	243,497	1	\$	152,365	1	\$	217,909	1	\$	149,903	1	\$	47,029	1	\$	309,611	1	\$	161,139	-
Design checking	0.75%	Item	1	\$	26,089	1	\$	16,325	1	\$	23,347	1	\$	16,061	1	\$	5,039	1	\$	33,173	1	\$	17,265	-
PM (incl Site Supervision)	3%	Item	1	\$	104,356	1	\$	65,299	1	\$	93,389	1	\$	64,244	1	\$	20,155	1	\$	132,690	1	\$	69,060	1
SUB TOTAL (Design and Supervision)				\$	373,941		\$	233,990		\$	334,645		\$	230,208		\$	72,223		\$	475,474		\$	247,464	
/IL WORKS	1			1						1			1						1					
Site office			1		\$5,641,900	0		J	0		J	0			0		J	0		J	d			1
1Site office	1	Item	1	s	30.000	0	s		0	ŝ		0	\$		0	s		0	s		0	\$		
2Traffic Management	1	Item	3000	\$	3,000	21000	s	21,000	26000	ŝ	26,000	11000	\$	11,000	11000	\$	11,000	16000	ŝ	16,000	3500	\$	3,500	
3Excavation and removal	\$36		8280	\$	297,045	2394	s	85,885	3330	\$	119,464	3592.8	s	128,892	1200	\$	43,050	8560	\$	307,090	3947	\$	141,613	-
4Fill ***	\$15			ŝ			\$			\$	-		\$			ŝ			ŝ			ŝ	,	
5New Road Construction / Road widening (Pavement)	\$72		14605	\$	1,047,909	3078	\$	220,847	4140	\$	297,045	6194	\$	444,420	1975	\$	141,706	15040	\$	1,079,120	7038	\$	504,977	
eRoad Rehab	\$15	m2	0	\$	-	7068	\$	108,671	11880	\$	182,655	1218	\$	18,727	1325	\$	20,372	6080	\$	93,480	0	\$		
7Reseal full Road	\$7	m2	0	\$	-	7068	\$	50,713	11880	\$	85,239	1218	\$	8,739	1325	\$	9,507	6400	\$	45,920	0	\$	-	-
8Concrete works (K&C)	\$67		2300	\$	153,238	2280	\$	151,905	3600	\$	239,850	2200	\$	146,575	500	\$	33,313	3200	\$	213,200	2040	\$	135,915	,
9Concrete works (Footpath)	\$67	m2	3450	\$	229,856	4560	\$	303,810	4125	\$	274,828	3300	\$	219,863	975	\$	64,959	6400	\$	426,400	3060	\$	203,873	1
Drainage pipes (600 Dia) (excavate, lay, 10backfill)	\$369	l/m	1236	\$	456,176	1208	\$	445,752	1902	\$	701,838	1153	\$	425,293	270	\$	99,528	1726	\$	636,976	1069	\$	394,363	5
11Drainage pits (SEP)	\$2,460	Item	13	\$	31,433	13	\$	31,160	20	\$	49,200	12	\$	30,067	3	\$	7,927	18	\$	43,733	11	\$	27,880	
12AG Drains	\$31	l/m	2300	\$	70,725	2280	\$	70,110	3600	\$	110,700	2200	\$	67,650	500	\$	15,375	3200	\$	98,400	2040	\$	62,730	J
13Lighting	\$76,875	l/km	1.15	\$	88,406	0.93	\$	71,494	1.35	\$	103,781	1.1	\$	84,563	0.3	\$	23,063	1.6	\$	123,000	1.02	\$	78,413	i
14Linemarking **	1	Item	46000	\$	46,000	31000	\$	31,000	51000	\$	51,000	5500	\$	5,500	16000	\$	16,000	67000	\$	67,000	5500	\$	5,500	,
16Bridge Structures *	\$80,000	Item	2	\$	160,000		\$	-	1	\$	80,000		\$	-		\$	-	2	\$	160,000	2	\$	160,000	4
Miscellaneous (include landscaping and 15tree planting)	1	Item	62000	\$	62,000	82000	\$	82,000	73000	\$	73,000	56000	\$	56,000	31000	\$	31,000	92000	\$	92,000	52000	\$	52,000	,
SUB TOTAL				\$	2,675,788		\$	1,674,345		\$	2,394,600		\$	1,647,287		\$	516,799		\$	3,402,319		\$	1,770,762	
Contingency	30%			\$	802,737		\$	502,304		\$	718,380		\$	494,186		\$	155,040		\$	1,020,696		\$	531,229	-
SUB TOTAL (Civil Works)				\$	3,478,525		\$	2,176,649		\$	3,112,980		\$	2,141,473		\$	671,838		\$	4,423,015		\$	2,301,991	
ST SUMMARY	-																		+					I
SUB TOTAL (Land Acquisition)					\$5,641,900		\$	-		\$			\$			\$			\$			\$		
SUB TOTAL (Design and Supervision)		1		\$	373,941		\$	233,990		\$	334,645		\$	230,208		\$	72,223		\$	475,474		\$	247,464	
SUB TOTAL (Civil Works)				\$	3,478,525		\$	2,176,649		\$	3,112,980		\$	2,141,473		\$	671,838		\$	4,423,015		\$	2,301,99	1\$
TOTAL PROJECT COST					\$9,494,366		\$	2,410,639		\$	3,447,626		\$	2,371,681		\$	744,061		\$	4,898,489		\$	2,549,45	\$
Developer Contribution Rate					100%			100%			100%			100%			100%			100%			100%	4
TOTAL DEVELOPER CONTRIBUTIONS Bridge structure and costs subject to Melbourne	-			[	\$9,494,366		\$	2,410,639	Assume	\$	3,447,626		\$	2,371,681	•	\$	744,061		\$	4,898,489		\$	2,549,45	\$2

\* Bridge structure and costs subject to Melbourne Water Requirements. \*\* Standard Street lighting (different rate to apply for nonstandards lighting) \*\*\* Assume Cut to fill

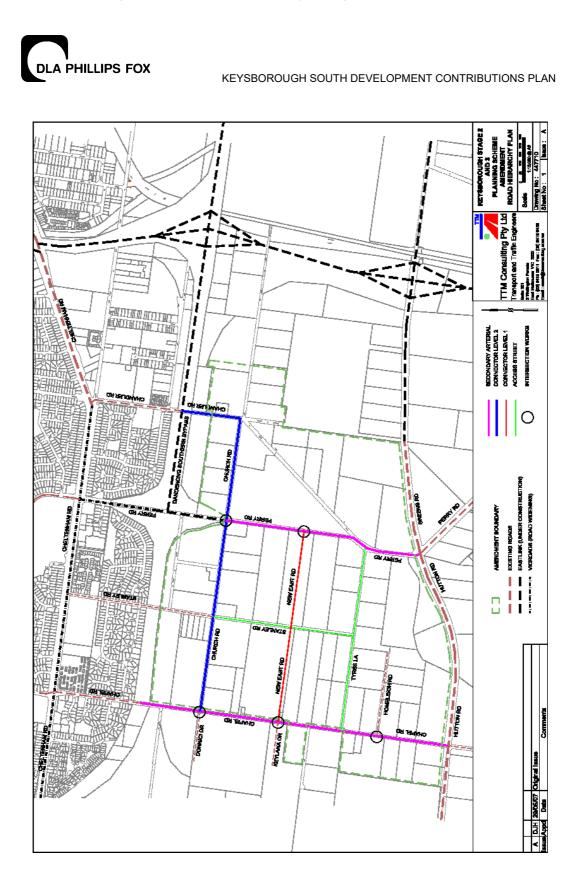
NOTE: Chapel St On-street Parking rate reduced in line with development frontage (approx 72% NOTE: The above costings do not include other road projects (ie Bend, Newson, Homeleigh, etc) within the development area. Should a contribution scheme be required for these road, it is in addition to the above roads.) The above is also exclusive of vehicle crossovers and provision of services (ie telecom, water, sewer, etc)



Schedule 2

**Road Hierarchy Plan** 

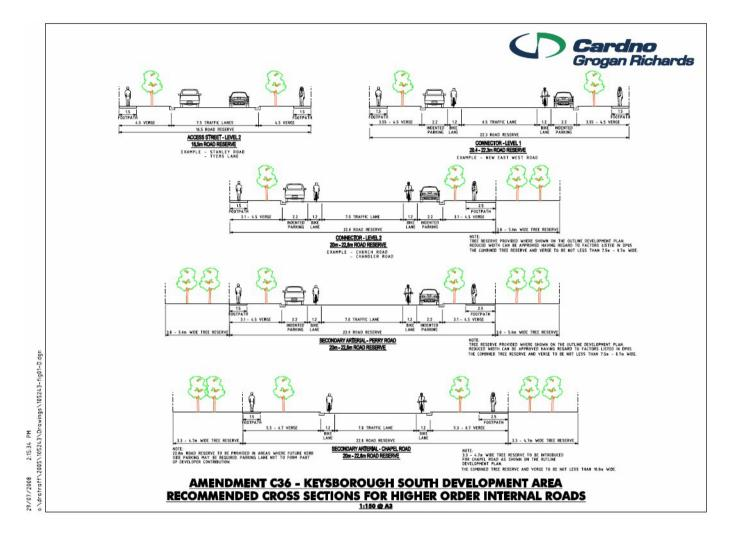
117446141 \ 0450052 \ ALW01



Schedule 3

**Cross Sections for Higher Order Internal Roads** 

<sup>117446141 \ 0450052 \</sup> ALW01



## Schedule 4

## List of Community Groups Land

Land	Title	Registered Proprietor	Area	Estimated Lot Yield if developed
Isik College Primary School	Volume 8377 Folio 379	Selimye Foundation	4.279ha	51
St Stephen Serbian Orthodox Church	Volume 10661 Folio 982	Popopic, Pinic, Kovacevic, Galonja, Zuban	4.267 ha	51
Vietnamese Community Centre and Church	Volume 9609 Folio 748	Roman Catholic Trust	3.889 ha	47
176 Chapel Road (former Uniting Church)	Volume 10492 Folio 608	Uniting Church in Australia Property Trust (Victoria)	0.405ha	5
Parkmore Soccer Club	Volume 9354 Folio 605	Mihaly Gyarmati, Mihaly Fraks, Julius Olasz and Janos Zdimirovic	2.081ha	24
Land to be used by the Department of Education as a primary school	Not determined as at date of this DCP	Not determined as at date of this DCP	3.5ha	42
Total			18.421 ha	220

## Schedule 5

### Indexation of Infrastructure Costs for all infrastructure items other than land

The development contribution (including any credits or cash payments for works undertaken in lieu of undertaking works) must be adjusted for all costs associated with all infrastructure items other than land and the DCP Contribution Costs according to the following method:

- The capital costs of each infrastructure item apart for roadworks must be adjusted by reference to the building price index from Melbourne published in the latest edition of Rawlinson's Australian Construction Handbook.
- The capital costs of each infrastructure item for roadworks must be adjusted by reference to the Construction Index Number which is defined as follows:

The Construction Index Number is the Road and Bridge Construction (Reference No. 4121) Victoria Index Number as first published in the Australian Bureau of Statistics publication "Catalogue No. 6427.0 Producer Price Indexes, Tables 15 and 16 – Output of the General Construction Industry". In respect of index numbers published by the Australian Bureau of Statistics (ABS), the first published index number, whether or not it is described as "preliminary", shall be used and no re-calculation shall be made on the basis of any subsequent revisions to the index number. The above ABS index is published quarterly.

- Revised infrastructure costs and the adjustment of the contributions must be calculated as at 1 July 2008 and thereafter on 1 July in each year.
- Within 14 days of the adjustments being made, the responsible authority must publish a notice of the amended contributions in a newspaper circulating the municipality and place the notice on its website.

#### **DCP Contribution Costs**

• The DCP Contribution Costs will be indexed in accordance with the Consumer Price Index - Melbourne All Groups (**CPI**), with the DCP Contribution Cost indexed on 1 July 2008 and thereafter on 1 July in each year.

#### Infrastructure costs for land

- In relation to the cost of land required for an infrastructure project listed in this DCP, the land value must be adjusted by adopting a revised land value per hectare determined according to the following method:
  - For the period up to acquisition of land by Council the adoption of a market value of a hectare of land, to the satisfaction of the responsible authority, which is the mid point between a valuation the broad acre value of land in the area of this DCP conducted by the Victorian Valuer-General and a registered valuer appointed by the President for the time being of the

Victorian Division of the Australian Institute of Land Valuers and Land Economists (Inc).

- After the land has been acquired by or vests in the Council, CPI.
- The revised land value must be calculated as of 1 July 2008 and thereafter as of 1 July in each year.
- Within 14 days of the adjustments being made the responsible authority must publish a notice of the amended market value of a hectare of land in a newspaper circulating in the municipality and place the notice on its website.
- The costs of the valuation may be added to the DCP Cost Contribution category of costs.

[This page has been intentionally left blank]

<sup>117446141 \ 0450052 \</sup> ALW01

#### Planning and Environment Act 1987

#### **GREATER DANDENONG PLANNING SCHEME**

#### AMENDMENT C246gdan

#### **INSTRUCTION SHEET**

The planning authority for this amendment is the City of Greater Dandenong.

The Greater Dandenong Planning Scheme is amended as follows:

#### Planning Scheme Ordinance

The Planning Scheme Ordinance is amended as follows:

- 1. In **Overlays** Clause 45.06, replace Schedule 1 with a new Schedule in the form of the attached document
- 2. In **Operational Provisions** Clause 72.04, replace the Schedule with a new Schedule in the form of the attached document

End of document.

#### 25/09/2008 C36

----

SCHEDULE 1 TO CLAUSE 45.06 DEVELOPMENT CONTRIBUTIONS PLAN OVERLAY

Shown on the planning scheme map as DCPO1.

#### **KEYSBOROUGH SOUTH DEVELOPMENT CONTRIBUTIONS PLAN**

#### 1.0 Area covered by this development contribution plan

25/09/2008 C36

Area covered by this development contributions plan is the area delineated in the planning scheme map identifying the Development Contributions Overlay Schedule 1.

#### 2.0 Summary of costs\*

06/06/2022 C220gdan

Facility	Total cost \$	Time of provision	Actual cost contribution attributable to development \$	Proportion of cost attributable to development %
Internal Road works	25,916,317	Years 5 to 10	25,916,317	100
Internal traffic management works	1,622,400	Years 5 to 10	1,622,400	100
External traffic management works	920,000	Years 1 to 15	920,000	100
Neighbourhood Centre	1,135,748	Years 5 to 10	749,594	66
Other community facilities	1,756,565	Years 1 to 10	1,159,333	66
Playing fields	1,892,850	Years 1 to 15	1,249,281	66
Public Open Space improvements	8,150,000	Years 1 to 15	8,150,000	100
DCP preparation costs	585,000	Years 1 to 5	585,000	100
TOTAL	41,978,000		40,351,925	

\*To be indexed in accordance with the formula contained in the Development Contribution Plan

#### **3.0** 06/06/2022 C220gdan

#### Summary of contributions\*

Facility	Levies payable by the development (\$)					
	Development Infrastructure		Community infrastructure		All infrastructure	
	residential	non-residential	residential	non-residential	residential	non-residential
Internal Road works	139,726.43				139,726.43	
Internal traffic management works	8,747.09				8,747.09	

Page 1 of 3

Facility	Levies payable by the development (\$)					
	Developme Infrastructu		Community infrastructu		All infrastructu	ire
	residential	non-residential	residential	non-residential	residential	non-residential
External traffic management works	4,960.13				4,960.13	
Neighbourhood			336.90		336.90	
Centre			per lot		per lot	
Other Community Infrastructure and playing fields		12,985.92			12,985.92	
Public Open Space improvements		43,940.29			43,940.29	
DCP preparation costs		3,154.00				3,154.00
TOTAL		213,513.86			336.90	
		per ha			per lot	

\*To be indexed in accordance with the formula contained in the Development Contribution Plan All Levies are per hectare of developable land unless otherwise stated

#### Land or development excluded from development contributions plan

66/06/2022-1-1----G220gdanProposed C246gdanExemptions from payment of development contributions apply in the following circumstances:

- Construction of a building or the construction or carrying out of works specified in Clause 62.02.
- Subdivisions specified in Clause 62.04.
- Construction of a building or the construction or carrying out of works to reinstate the pre-existing standard of buildings damaged or destroyed.
- Construction of a building or the construction or carrying out of works or subdivision by or on behalf of Greater Dandenong City Council that implements infrastructure funded by *Keysborough South Development Contribution Plan* (February 2008amended July 2023).
- Construction of a building or the construction or carrying out of works or subdivision by or on behalf of, and for the specific purpose of, the institutions listed below and on the land listed below:
  - Isik College Primary School, 139 Chapel Road, Keysborough
  - St. Stephen Serbian Orthodox Church, 115 Church Road, Keysborough
  - Vietnamese Community Centre and Church, 225 Hutton road, Keysborough
  - Former Uniting Church, 176, Chapel Road, Keysborough

4.0

- Parkmore Soccer Club, 185 Chapel Road, Keysborough
- Primary School, Department of Education (Not determined at the date of the DCP)
- Note: This schedule sets out a summary of the costs and contributions prescribed in the development contributions plan. Refer to the incorporated development contributions plan for full details.

# 14/03/2019<br/>GC123SCHEDULE TO CLAUSE 72.04 DOCUMENTS INCORPORATED IN THIS PLANNING<br/>SCHEME

#### 1.0 Incorporated documents

<del>12/11/2020</del>--/--/ <del>C217gdan</del>Proposed C246gd

ame of document	Introduced by:
7 Wilma Avenue, Dandenong - August 2020	C226gdan
00 Glasscocks Road, Lyndhurst - Crown Allotment 2030, Parish of Lyndhurst Ielbourne Chevra Kadisha Cemetery, September 2009	C111
bbotts Road Level Crossing Removal Project, Incorporated Document, lovember 2017 (amended December 2017)	GC87
Bunurong Memorial Park Concept Plan (October 1993)	C31(Part 1)
aulfield Dandenong Rail Upgrade Project, Incorporated Document, April 016	GC37
Central Dandenong Comprehensive Development Plan, August 2010	C126
ity of Greater Dandenong Gateways Strategy, December 2011	C124
cranbourne Line Upgrade Incorporated Document, February 2020	GC143
andenong Cemetery incorporated plan (17 February 2004)	C31(Part 1)
andenong Primary School (1403) incorporated plan (24 March 2005)	C31(Part 3)
andenong Railway Precinct Comprehensive Development Plan, Tract onsultants, August 2012	C171
andenong South Industrial Area Extension Development Contributions Plan, ersion 4.3, January 2015	C177
andenong South Industrial Area Extension Structure Plan, January 2009	C87
andenong South Native Vegetation Precinct Plan, January 2009	C87
andenong West Primary School incorporated plan (3 December 2002)	C31(Part 1)
eclared Project Area - Central Dandenong, August 2010	C121
state 1 – Office Development, 103 Princes Highway, Dandenong South, ine 2011	C145
state 1 – Project Oxygen, 101 Princes Highway, Dandenong South, June 011	C145
eneral Motors Holden Factory incorporated plan (December 2003)	C31(Part 2)
illette Factory incorporated plan (June 2005)	C31(Part 3)
łarvey Norman/Ikea Development', 917 Princes Highway, Springvale, August 009	C120
leinz Factory incorporated plan (February 2008)	C75
ternational Harvester Factory incorporated plan (24 September 2003)	C31(Part 1)
corporated Document EGO Pharmaceuticals, Logis Eco-Industrial Park orth, June 2014	C184
aufland Supermarket and complementary uses, 1-3 Gladstone Road, andenong, Incorporated Document, March 2019	GC123
eysborough South Stages Development Contributions Plan <del>, July</del> <u>008</u> (Amended July 2023)	C36C246gdan
elbourne Metro Rail Project: Upgrades to the Rail Network Incorporated ocument, May 2018	GC96

Name of document	Introduced by:
Monash Freeway Upgrade Project Incorporated Document, March 2016	GC47
Monash Freeway Upgrade Project (Stage 2) Incorporated Document, August 2018	GC103
Mordialloc Bypass (Freeway) Incorporated Document, July 2019	GC107
Mordialloc Creek Environmental Strategy and Opportunities Report, 1992	C5
Neutral Fuels, No. 76 Licola Crescent, Dandenong South, March 2012	C165
Pound Road West (Abbotts Road to South Gippsland Highway) Upgrade Project, Incorporated Document, February 2019	C214gdan
Sandown Racecourse incorporated plan (3 December 2002)	C31(Part 1)
Signage: Dandenong Basketball and Volleyball Stadium, 28 July 2008	C97
Sky Sign, National Water Sports Centre, 15 June 1999	C3
South Gippsland Highway, Dandenong South Level Crossing Removal Project Incorporated Document, September 2019	GC136
Swire Cold Storage Pty Ltd, Lyndhurst CDC - Stage 2, November 2004	C58
The Necropolis incorporated plan (3 December 2002)	C31(Part 2)

# 4.2 OTHER

# 4.2.1 Draft Minutes of Springvale Community Hub Committee Meeting - 5 October 2023

Responsible Officer:	Executive Director Community Strengthening	
Attachments:	1.	Draft Minutes Springvale Community Hub Committee Meeting 5 October 2023 [ <b>4.2.1.1</b> - 4 pages]

## **Executive Summary**

- 1. At the Council meeting held 23 April 2018, Council resolved in part to *invite Advisory Committees and Reference Groups to submit meeting minutes for Council endorsement*. This resolution also allowed interested Councillors (and those that attend these Committees and Reference Groups) to speak to the meeting about items discussed at these meetings.
- 2. This report recommends that the Draft Minutes of the Springvale Community Hub Committee meeting held on 5 October 2023 as provided in Attachment 1 to this report be noted by Council.



# Background

- 3. Greater Dandenong Council is represented on a wide range of Committees, Reference Groups and Advisory Groups which frequently reflect the interests of individual Councillors in serving the broader community in their role. A full listing of these appointments is confirmed each November at Council's Meeting to elect the Mayor and Deputy Mayor and is available via Council's website.
- 4. The resolution of Council made on 23 April 2018 provides for Minutes of meetings held by Advisory Committees or Reference Groups to be submitted to Council for information purposes and for noting. To ensure they are provided to Council in a timely manner, Minutes of these Advisory Committees or Reference Groups are submitted to Council typically in a draft form (in that they have not yet been adopted by the relevant Committee). If significant material changes occur when they are adopted by the Advisory Committee or Reference Group, then those Minutes would then be resubmitted to Council for noting.
- 5. As such, Draft Minutes are provided as Attachment 1 to this report.
- 6. There are no financial implications associated with the development and submission of this report.

# Links to the Community Vision and Council Plan

- 7. This report is consistent with the following principles in the Community Vision 2040:
  - Safe and peaceful community.
  - Embrace diversity and multiculturalism.
  - Sustainable environment.
  - Art and culture.
- 8. This report is consistent with the following strategic objectives from the Council Plan 2021-25:
  - A socially connected, safe and healthy city.
  - A city that respects and celebrates diversity, our history and the arts.
  - A city of accessible, vibrant centres and neighbourhoods.
  - A Council that demonstrates leadership and a commitment to investing in the community.

# **Legislative and Policy Obligations**

- 9. This report has considered Council's legislative and policy obligations (where applicable) as outlined in the Report Considerations section detailed in the front of this Agenda. The applicable obligations considered and applied are:
  - The Overarching Governance Principles of the *Local Government Act* 2020.
  - The Gender Equality Act 2020.
  - Victorian Charter of Human Rights and Responsibilities 2006.
  - Climate Change and Sustainability.



## Recommendation

That Council notes the Draft Minutes of the meeting for the Springvale Community Hub Committee as provided in Attachment 1 to this report.

Advisory Committee or Reference Group Name:	Springvale Community Hub Committee Meeting
Date of Meeting:	5 October 2023
Time of Meeting:	5.45pm – 7.30pm
Meeting Location:	Springvale Community Hub

Attendees: Louisa Willoughby (Chair) (LW), Chris Keys (CK), Dani Holl (DH), Gaye Guest (GG), Zoë Mohl (ZM), Vinh Luong (VL), Silvia Mastrogiovanni (SM), Cr Richard Lim (City of Greater Dandenong [CGD]), Director Community Strengthening (CGD), Acting Manager Community Arts, Culture and Library Services (CGD), Acting Community Precincts Strategic Operations Coordinator (CGD), Acting Community Development Officer - Springvale Community Hub (CGD)

#### **Apologies:**

Elena Sheldon (ES), Matthew Kirwan (MK), Sarita Kulkarni (SK),

Minutes: Acting Business Support Officer Arts, Culture and Library Services (CGD)

Item No.	Item	Action	Action By
1	<b>Acknowledgement of Country</b> "We acknowledge the Traditional Custodians of this land, the Bunurong People, and pay respects to their Elders past and present.		Chair
	We recognise and respect their continuing connections to climate, Culture, Country and waters and we also pay our respects and acknowledge all Aboriginal and Torres Strait Islander peoples and their Elders present here today, in acknowledging their journey."		
2.	Apologies Apologies noted.		Chair
3.	<ul> <li>Minutes</li> <li>Endorsement of the previous minutes for meeting held on 25 July 2023.</li> <li>Minutes Moved ZM Seconded GG</li> <li>Endorsement of minutes for meeting held on 13 December 2022 with amendments.</li> <li>Amend item 4: Springvale Hub Committee update – remove paragraph 'Officers presented Council with two suggestions, the committee being disbanded and moving to an informal working group or going out to the public for renomination'.</li> <li>Minutes Moved CK Seconded DH</li> </ul>		Council Officers
4.	<b>Conflicts of Interest</b> No conflicts of interest in relation to agenda.		
5.	Welcome and Introduction - Director Community Strengthening Been working for Council for almost 6 months, slowly getting		

around to meeting all Committees and groups since starting. Background is in community sector, not local government. Feel privileged to have the opportunity to work with all different community areas under one umbrella and excited to have the opportunity to cross pollinate.
<ul> <li>Questions/comments:</li> <li>CK –What's your view on community committees such as this one and what strengths they can have and not have in influencing strategy of City of Greater Dandenong going forward?</li> </ul>
Director – In terms of Committees, I have been on committees in the past – to me they are imperative/critical. CGD has such a diverse community, one size does not fit all, and it is really important that are really clear on the roles and responsibilities.
<ul> <li>VL – Is your aim as Director to act as a bridge between and community?</li> </ul>
Director – I am responsible essentially for all of the community facing services and programs within City of Greater Dandenong.
• CK – We seem to have a lot of acting officers, wondering whether there is a time frame of appointments of these?
Director – Yes there is lots. When I started within Community Strengthening there has been an acting structure for nearly two years. I am very keen/committed to get roles vacant or acting roles advertised and appointed as a matter of priority.
• GG – We are finding Heritage very lacking at the moment, is that something that you are interested in and would push and maybe get another staff member?
Director – One of my previous roles I worked closely with people responsible for the archives and heritage facilities. I am really interested and understand the significant value that it has for the community. It is very important – in terms of if we will put an extra staff member specifically. I can't answer that right now. Civic Facilities currently falls under a different Directorate, whereas the re-structure could allow for community needs to be met more successfully.
• GG – I think as a resident my criticism would be that so many departments seem siloed and if they could talk across teams – we would open up discussion far more.
Director – Yes, I can only speak for my team who I have spent a lot of time with for the past months. There is a real desire, and it's obvious that it is needed – it's about how we breakdown some of the system process' that inhibits people's ability to effectively do that.

			[
_	<ul> <li>LW – I think also too realising that the world of meeting rooms and things like that has changed post covid. Realising that there are commercial businesses as competitors. Our current Hub pricing is more expensive then where we work, for certain rooms. The idea that you give 20 days notice for a booking is a barrier.</li> </ul>		
6.	<b>SCH Report</b> Discussions occurred around increased visitation and groups running programs.		
	DH – Noted report has a break down on workshops and events for January to September, and October to December. However, doesn't identify if programs are missing gaps in the community or where reach is failing.		
	Group agreed to add target audience into the report, that would help us identify if hitting the target	For future SCH reports to include the indented target audience for activities and if this was met.	Council Officers
7.	Small group discussions		
	<ul> <li><u>Accessible hiring including fees and charges</u></li> </ul>		
	LW - Fees and charges issue is a main priority due to Council doing mid year budget. Now is a good time to trial something and commence planning for the 2024/2025 budget.		
	ZM – Explore the possibility for a freebie month or discounts for different community groups which could lead to future bookings.		
	Council – When SCH first opened the Hub the fees and charges were benchmarked against similar facilities and were discounted by 25% on that benchmarking. The Springvale Community Hub Action Plan has aimed to develop a Community Partnership Framework and that's around working with community groups to partner with them to deliver programs and services, in an affordable manner which is still to be developed.	Members to send questions, examples of	Committee Members
	Motion to put together a Working Group to look at fees and charges and Partnership Framework and to prepare some option papers for the December 2023 meeting. Working Group members: LW, MK, CK and ZM.	groups that have had issues and what the working group should focus on to Coordinator and Working	Committee Members
	Moved LW Seconded CK	Group Members.	
	Director – Mid Year Budget closes on 8 October. Due to the restructure happening – they can put up a report to Council in the new year with the fees and charges evidence.	Working group to meet and report back to broader Committee at next	
	<ul> <li><u>Discussion around promotion of events</u> GG – There needs to be a calendar across the different</li> </ul>	meeting.	

	Meeting closed: 7:36pm		
10.	<b>Next Meeting</b> Change next meeting date to Thursday 23 November 2023 from 5:45pm – 7.30pm.	Officer to send out a calendar invite to Committee Members with the new meeting date.	Council Officers
9.	Urban Harvest People involved to discuss this item offline.	Members to discuss offline	All
8.	<ul> <li>GG – Over 60% of the CGD community don't read or speak English.</li> <li>CK – Which means that you are probably going to be targeting a language group, rather than a lot of language groups for one event.</li> <li>Cr Lim – Handout promotional postcards to people in the community who are shopping and at school.</li> <li>Café at the Hub</li> <li>ZM - Waste and Sustainability issues in relation to the plastic cups. Is there a way the Hub can support the café to provide reusable mugs?</li> <li>Officers – Staffing issue and the cost associated – the staff would need to go around the Hub to collect all the mugs. The cost of biodegradable would be cost prohibited for them.</li> <li>Their lease dictates Council can't enforce sustainability measures on the café that would make the business financially unviable.</li> <li>The Committee noted a number of sustainability concerns. The Committee is very keen to see Council explore a new lease, explore things with the current tenants when and where viable around subsidies for biodegradable cups or discounts for people bringing their own cup.</li> </ul>		
	activities at different sites – so special things don't clash. SM – The events would be good to be communicated in different languages of the target group, so it's not just English. If it's communicated in English then you will miss out on others that are in the target group who don't read or speak it.		



# 4.2.2 Draft Minutes of Multicultural and People Seeking Asylum Committee Meeting -19 September 2023

Responsible Officer:	Executive Director Community Strengthening	
Attachments:	1.	Draft Minutes of Multicultural and People Seeking Asylum Meeting 19 September 2023 [ <b>4.2.2.1</b> - 4 pages]

# **Executive Summary**

- 1. At the Council meeting held 23 April 2018, Council resolved in part to *invite Advisory Committees and Reference Groups to submit meeting minutes for Council endorsement*. This resolution also allowed interested Councillors (and those that attend these Committees and Reference Groups) to speak to the meeting about items discussed at these meetings.
- 2. This report recommends that the Draft Minutes of the Multicultural and People Seeking Asylum Committee Meeting held on 19 September 2023 as provided in Attachment 1 to this report be noted by Council.



# Background

- 3. Greater Dandenong Council is represented on a wide range of Committees, Reference Groups and Advisory Groups which frequently reflect the interests of individual Councillors in serving the broader community in their role. A full listing of these appointments is confirmed each November at Council's Meeting to elect the Mayor and Deputy Mayor and is available via Council's website.
- 4. The resolution of Council made on 23 April 2018 provides for Minutes of meetings held by Advisory Committees or Reference Groups to be submitted to Council for information purposes and for noting. To ensure they are provided to Council in a timely manner, Minutes of these Advisory Committees or Reference Groups are submitted to Council typically in a draft form (in that they have not yet been adopted by the relevant Committee). If significant material changes occur when they are adopted by the Advisory Committee or Reference Group, then those particular Minutes would then be resubmitted to Council for noting.
- 5. As such, Draft Minutes are provided as Attachment 1 to this report.
- 6. There are no financial implications associated with the development and submission of this report.

# Links to the Community Vision and Council Plan

- 7. This report is consistent with the following principles in the Community Vision 2040:
  - Safe and peaceful community.
  - Education, training, entrepreneurship and employment opportunities.
  - Embrace diversity and multiculturalism.
- 8. This report is consistent with the following strategic objectives from the Council Plan 2021-25:
  - A socially connected, safe and healthy city.
  - A city that respects and celebrates diversity, our history and the arts.

# **Legislative and Policy Obligations**

- 9. This report has considered Council's legislative and policy obligations (where applicable) as outlined in the Report Considerations section detailed in the front of this Agenda. The applicable obligations considered and applied are:
  - The Overarching Governance Principles of the *Local Government Act* 2020.
  - The Gender Equality Act 2020.
  - Victorian Charter of Human Rights and Responsibilities 2006.
  - Climate Change and Sustainability.



# Recommendation

That Council notes the Draft Minutes of the meeting for the Multicultural and People Seeking Asylum Committee held on 19 September 2023 as provided in Attachment 1 to this report.

Advisory Committee or Reference Group Name:	Multicultural and People Seeking Asylum Advisory Committee (MAPSAAC)
Date of Meeting:	19 September 2023
Time of Meeting:	9.30am-11.30am
Meeting Location:	Online via Microsoft Teams

Chairperson: Kylie Reid (Chisholm Institute – Foundation College)

#### Attendees:

Sri Samy (Friends of Refugees), Jennifer Sinclair (Life Without Barriers), Nazir Yousafi (Victorian Afghan Association Network), Ifrin Fitlock (Sisterworks), Peter McNamara (South East Community Links [SECL]), Chaw Po (Community Member), Ali Al Lawati (Community Member), Qutbiallam Timor (Refugee Resource Hub - Asylum Seeker Resource Centre), Aran Mylvaganam (South East Monash Legal Service), Adwin Town (Voice of Outer South East), Jacquie McBride (Monash Health) and Community Advocacy Officers (Greater Dandenong City Council [CGD]).

Guests: Sophie de Rohan (Refugee Legal) and Tom Studans (Refugee Legal).

**Apologies:** Mayor Cr Eden Foster (CGD), Lara Ghobrial (Life Without Barriers), Rachel Hashemi (Australian Red Cross) and Roz Blades AM (Community Member).

ltem No.	Item	Action	Action by
1.	Welcome and Acknowledgement of Country Chair welcomed returning and new members and acknowledged country –	-	-
	We acknowledge the Traditional Custodians of this land, the Bunurong People, and pay respects to their Elders past and present.		
	We recognise and respect their continuing connections to climate, Culture, Country and waters and we also pay our respects and acknowledge all Aboriginal and Torres Strait Islander peoples and their Elders present here today, in acknowledging their journey.		
2.	<ul> <li>MAPSAAC Housekeeping         <ul> <li>Communication preferences – members agreed to continue using MS Teams Channel for communications outside of meetings.</li> <li>Last meeting to be held on 5 December 2023 (in-person). Preference for meeting at Springvale Community Hub.</li> </ul> </li> </ul>	Teams Channel link to be shared with members.	Community Advocacy Officer (CGD)
3.	<ul> <li>Greater Dandenong Multicultural Communities Network (MCN)- Update by Community Advocacy Officers (CGD).</li> <li>The Greater Dandenong Multicultural Communities Network has been established to assist Council in its ability to receive community advice and feedback on its plans, strategies, frameworks and policies where community consultation is sought.</li> <li>The informal structure of the Network enables greater community accessibility for several reasons. These include uncapped membership numbers, a commitment to a broad representation of community members, and the use of various communication channels – email, phone, and face-to-face.</li> </ul>		

If the details of the attachment are unclear please contact Governance on 8571 5235.

	<ul> <li>Members will have the opportunity to provide advice and feedback to the MAPSAAC and other Council Advisory Committees on matters relevant to the communities they represent.</li> <li>The Network currently consists of 15 members.</li> <li>MAPSAAC members agreed for the MCN to be invited to the December MAPSAAC meeting to meet and network with each other.</li> </ul>	MCN members to be invited to next MAPSAAC meeting.	Community Advocacy Officer (CGD)
4.	<ul> <li>Anti-Racism Support Network in Greater Dandenong – Update by Community Advocacy Officer (CGD).         <ul> <li>Victoria University released a report in April 2023 recommending effective ways for residents in Melbourne's southeast region to speak out against racism and find support services in their local areas.</li> <li>The study was conducted in partnership with the Cities of Casey and Greater Dandenong.</li> <li>Through surveys, focus groups and workshops conducted over 18-months in 2021 and 2022, the project uncovered residents' experiences with racism, views on reporting, and anti-racism support services.</li> <li>The newly formed Anti-Racism Support Network is the direct result of the study and aims to provide a 'first point of contact' for those who have experienced racism, offering a culturally safe and emotionally supportive space for people to speak out and jointly explore further support options (e.g., referral to specialised services).</li> <li>MAPSAAC members expressed interest to join the Support Network.</li> </ul> </li> </ul>	Members to be sent information about joining Network.	Community Advocacy Officer (CGD)
5.	<ul> <li>Resolution of Status (RoS) visa Community Engagement Campaign - Sophie de Rohan and Tom Studans (Refugee Legal)         <ul> <li>Refugee Legal is seeking local knowledge and insight in developing an outreach strategy to meet the legal needs of refugees, people seeking asylum and migrants in Dandenong and the surrounding South-East region.</li> <li>Of particular interest are those still on Temporary Protection Visas or Safe Haven Enterprise Visas, who are eligible for Resolution of Status (RoS) conversion to permanent residency but have not yet applied.</li> <li>Based on the most recent data supplied by Department of Home Affairs, there are 63 such residents in the City of Greater Dandenong, with 22 from Afghanistan being in Dandenong and 14 identified as stateless residing in Springvale. Others are from Iran, Pakistan and Sri Lanka.</li> <li>Co-ordinating a targeted local campaign via a mix of social media, word-of-mouth and direct engagement by Council, as well as ethnic associations and service providers, will hopefully ensure these members of our community have all the information and legal support they need to navigate the RoS process.</li> <li>MAPSAAC members commented on challenges with connecting through to Refugee Legal's helpline.</li> <li>General legal enquiries can be made via email at admin@refugeelegal.org.au.</li> <li>Resources in a variety of community languages are available on the Refugee Legal website at https://refugeelegal.org.au/get-help/tpvs-shevs- conversion-to-a-permanent-visa/.</li> </ul> </li> <li>Further resources and promotional material will be developed by Refugee Legal in the near future for</li> </ul>	Refugee Legal survey to be distributed to members.	Community Advocacy Officer (CGD)

6.	<ul> <li>Greater Dandenong Multicultural Communities for the Voice Event - Sunday 8 October, Dandenong Civic Centre <ul> <li>Greater Dandenong City Council supports a YES vote for the National Referendum Voice to Parliament and Council is calling Multicultural Leaders to join as Champions for a community event on 8 October 2023 at 1-3pm, Harmony Square, Dandenong.</li> <li>Council is seeking their support, as key leaders to be a champion of the community, to engage and invite their community to attend this event.</li> <li>This event provides the opportunity to hear from panellists as Traditional Custodians and First Nations Elders about why they are in support of a YES Vote and what it means to their community.</li> <li>This event is being held in partnership with Bunurong Land Council and the Ethnic Communities Council of Victoria (ECCV). Aboriginal and Torres Strait Islander Peoples are best placed to inform policies and laws that impact their lives. A Voice to Parliament will pave an enduring path to improved self-determination, outcomes, opportunity and leadership.</li> <li>As the most culturally diverse municipality in Australia, the City of Greater Dandenong demonstrates deep respect for other cultures. Council supports the Uluru Statement from the Heart in its entirety and the Statement invites all people across Australia to join in a future that recognises and celebrates the strength and wisdom of all Aboriginal and Torres Strait Islander peoples of this country.</li> <li>The purpose of the event is to ensure the community have accurate information and advice to support an informed decision at the National Referendum Voice to Parliament voting day on Saturday 14 October.</li> </ul> </li> </ul>		
7.	<ul> <li>Australian Government Multicultural Framework Review – Mayoral Taskforce Submission</li> <li>The Mayoral Taskforce Supporting People Seeking Asylum is preparing a submission for the Australian Government Multicultural Framework Review.</li> <li>The submission will be focused on the barriers of settlement for refugees and humanitarian arrivals in Australia, the financial and social vulnerability of those without access to basic support services and the wider implications of cost-shifting, which has shifted the onus of supporting these settlers to charities, local government and communities.</li> <li>Recommendations are proposed to meet the needs of refugees and people seeking protection in Australia and lift the barriers to their inclusion and safe settlement in Australia.</li> </ul>	-	-
8.	Other Business         • Nazir Yousafi (Victorian Afghan Association Network) and Qutbiallam Timor (Refugee Resource Hub) commented on the delays experienced and concerns from Afghan community re conversion to Resolution of Status permanent visas. Very few RoS visas have been granted to the Afghan community to date according to the website <u>https://www.homeaffairs.gov.au/help-and-</u> <u>support/afghanistan-update</u> ; there is community distrust with the Federal Government and the delays are being perceived by the Afghan community as discrimination given the higher rates of transition to permanent visas amongst other ethnic communities.	-	-

	Chair acknowledged and thanked Mayor Eden Foster's contribution to MAPSAAC for 2023.		
9.	Meeting closed 11.30am.	-	-



# 4.2.3 Community Support Grants Program 2023 - Round 2

Responsible Officer:	Executive Director Community Strengthening
Attachments:	1. Arts Festivals and Events Grants Round Two 2023
	Attachment 1 [ <b>4.2.3.1</b> - 1 page]

2. Community Development Grants Round Two 2023 Attachment 2 [**4.2.3.2** - 1 page]

# **Executive Summary**

- 1. This report Council offers fit-for-purpose funding programs to support community-led responses to emerging needs and facilitate community inclusion, place activation and broad participation.
- 2. This report outlines the assessment of applications submitted to two (2) grant categories under the 2023 Community Support Grants Program:
  - Arts, Festivals and Events Grants Round 2
  - Community Development Grants Round 2
- 3. All applications have been checked for eligibility by Council Officers and assessed by an independent Community Grants Assessment Panel. The Panel recommendations are presented in this report.
- 4. This report recommends that Council endorses the recommendations for Community Support Grants as outlined in the Attachments to this report.



# Background

- 5. The Community Support Grants Program policy contains two (2) grant categories:
  - Arts, Festivals and Events Grants
  - Community Development Grants.
- 6. Under the program there are two (2) funding rounds per annum. This report considers Round Two applications.

# **Eligibility Check**

- 7. Applications made to the Community Support Grants Program undergo an eligibility check by Council officers to ensure that applicants are incorporated non-profit organisations (unless auspiced), are meeting key compliance requirements of Consumer Affairs Victoria and have met past grant acquittal reporting requirements of Council.
- 8. Applications deemed eligible are progressed for assessment. Ineligible applications do not progress and officers will advise applicants of this outcome upon endorsement of this report.

## **Community Grants Assessment Panels**

- 9. Community Grants Assessment Panels include Councillors, community representatives, and Council officers with broad experience and diverse knowledge.
- 10. Panel members are governed by a Terms of Reference and a signed Code of Conduct. Each member was provided with induction information and throughout the assessment process were supported by Council officers.
- 11. For each grant category individual panel members were tasked to complete an initial online assessment. These assessment scores were then consolidated and presented to a scheduled panel meeting for qualitative discussion and final recommendations.

## Round Two of the 2023 Community Support Grants

- 12. Round Two of the 2023 Community Support Grants was opened online on 17 July 2023 and closed 21 August 2023.
- 13. The round was highly promoted via electronic and printed material, through Council networks and social media.
- 14. Grant information and writing workshops were offered in person and via online platforms. Applicants also had opportunity to access face-to-face and remote support from Council officers to assist them develop grant applications.

## Arts, Festivals and Events Grants

- 15. This grant category offers single year grants of up to \$10,000 to support projects that promote community connection, cross cultural exchange and appreciation of cultural diversity. Individual artists may apply for funding of up to \$5,000 for projects with high artistic merit that attract new audiences, are accessible and inclusive, and activate public spaces.
- 16. A total of 25 applications were submitted to the Arts, Festivals and Events Grants category. One (1) application was ruled ineligible.
- 17. This left a total of 24 applications to be assessed seeking total funding of \$198,668.
- The Community Grants Assessment Panel members individually assessed applications online between 25 September – 19 October 2023. The Panel convened on 19 October 2023 to qualitatively discuss the consolidated applications and make final recommendations.

- 19. Following this it is recommended that eight (8) applications be funded a total of \$42,260.00.
- 20. A list of all applications recommended for funding through the Arts, Festivals and Events category is provided in Attachment 1.

## **Community Development Grants**

- 21. This grant category offers single year grants of up to \$10,000 to support projects that build community capacity, foster social inclusion, community harmony and participation.
- 22. A total of 38 applications were submitted to the Community Development category. Four (4) applications were ruled ineligible and one (1) application was withdrawn by an applicant.
- 23. This left a total of 33 applications to be assessed seeking total funding of \$258,807.55.
- 24. The Community Grants Assessment Panel members individually assessed applications online between 25 September – 24 October 2023. The Panel convened on 24 October 2023 to discuss the consolidated applications and make final recommendations. Following this it is recommended that 19 applications be funded a total of \$109,460.00.
- 25. A list of all applications recommended for funding through the Community Development category is provided in Attachment 2.

## Support for Unsuccessful Applicants

26. All unsuccessful applicants will be contacted by Council officers and offered feedback and assistance to support them to submit an application in future Community Grants Program rounds.

## **Grant Acquittal Reports**

27. Grant recipients are required to submit a grant acquittal report within one (1) month of the project being completed. The report will include a description of the activities delivered and outcomes achieved by the grant recipient, and detail on how the funds were spent.

# Key Points / Issues / Discussion

## Proposal

- 28. It is proposed that Council endorse the recommendations as shown in Attachments 1 and 2 for funding through the following grant categories:
  - Attachment 1 Arts, Festivals and Events Grants Round 2.
  - Attachment 2– Community Development Grants Round 2.
- 29. For the 2023 Arts, Festivals and Events Grant Round One there are 8 applications recommended for funding as listed in Attachment 1.
- 30. For the 2023 Community Development Grant Round Two there are 19 applications recommended for funding as listed in Attachment 2.

## **Financial Implications**

31. The Community Support Grants Program has a Budget of \$320,000 for the 2023/24 financial year. A total of \$166,124.75 was allocated in July 2023 for Round One. This left \$153,875.25 to be allocated in Round Two. The the recommended amount for Round Two (being \$151,720) is therefore within budget.



# Community and Stakeholder Consultation

- 32. During the assessment process Council Officers offered staff from across the organisation the opportunity to provide information and advice regarding the merits of funding applications.
- 33. Officers conducted extensive eligibility checks of applications including compliance documentation, financial reports, past grants acquittal history and other matters where relevant.
- 34. All eligible applications were assessed by Community Grants Assessment Panels. Panels included Councillors, community representatives who submitted expressions of interest and Council officers with broad experience and diverse knowledge.
- 35. Community Grants Assessment Panels' recommendation of eligible applications for funding are presented for endorsement.

# Links to the Community Vision and Council Plan

- 36. This report is consistent with the following principles in the Community Vision 2040:
  - Safe and peaceful community.
  - Education, training, entrepreneurship and employment opportunities.
  - Embrace diversity and multiculturalism.
  - Sustainable environment.
  - Mind, body and spirit.
  - Art and culture.
- 37. This report is consistent with the following strategic objectives from the Council Plan 2021-25:
  - A socially connected, safe and healthy city.
  - A city that respects and celebrates diversity, our history and the arts.
  - A city of accessible, vibrant centres and neighbourhoods.
  - A city that supports entrepreneurship, quality education and employment outcomes.
  - A Council that demonstrates leadership and a commitment to investing in the community.

# **Legislative and Policy Obligations**

- 38. This report has considered Council's legislative and policy obligations (where applicable) as outlined in the Report Considerations section detailed in the front of this Agenda. The applicable obligations considered and applied are:
  - The Overarching Governance Principles of the Local Government Act 2020.
  - The Gender Equality Act 2020.
  - Victorian Charter of Human Rights and Responsibilities 2006.
  - Climate Change and Sustainability.
  - Related Council Policies, Strategies or Frameworks.

# Conclusion

- 39. This report recommends funding of the 2023 Community Support Grants Program Round Two.
- 40. These recommendations are presented to Council for endorsement.

## Recommendation

That Council endorses the recommendations as detailed in:

- 1. Arts, Festivals and Events Grants Round 2 as provided in Attachment 1 to this report; and
- 2. Community Development Grants Round 2 as provided in Attachment 2 to this report.

## Community Support Grants Program 2023 Round 2 - ATTACHMENT 1

# Arts, Festivals and Events Grants – Round 2

Organisation	Project Title	Recommended Amount
877 Community Support Centre	2024 Multicultural Dragon Boat Festival	\$4,000.00
Afri-Aus Care	The UBUNTU Black Rhinos Festival	\$4,000.00
Connection Arts Space Inc.	Artist in Residence - WOT x CAS	\$5,000.00
Fusion Theatre	The Weathering Project: exploring resilience through inclusive theatre	\$10,000.00
Mrs Aseel Tayah	Ardna Musical part	\$5,000.00
Noble Park Community Centre	Artism - Advocating for creative people with a disability	\$6,260.00
Springvale Mandarin Network Inc	20th Year Anniversary Celebration Dragon Boat Festival	\$3,000.00
Zimbabwe Community in Australia (Vic)	Zimbabwe Easter Challenge 2024	\$5,000.00
	Total	\$42,260.00

## Community Support Grants Program 2023 Round 2 - ATTACHMENT 2

# Community Development Grants - Round 2

Organisation	Project Title	Recommended Amount
AFGHAN AUSTRALIAN ASSOCIATION OF VICTORIA INC	Together: Building Community through Social Support	\$2,750.00
Bakhtar community organisation	The First 4 Minutes – Community Response to Cardiac Arrest	\$4,000.00
Dandenong Church of Christ	Women for Hope	\$3,000.00
Dandenong West Cricket Club Inc.	Promote and increase the participation of sport of junior players.	\$5,000.00
Friends of Refugees Inc	Weekly homework and tutoring club for disadvantaged children	\$4,160.00
Keysborough Learning Centre	Online Safety for All - Basics and Beyond	\$4,500.00
Lions Club of Dandenong Inc	Send Kids to Lions Licola School camp	\$4,000.00
Mental Health Foundation Australia	Multicultural Youth Resilience Project	\$5,000.00
Scope (Aust) Ltd	Inclusive Hockey in Greater Dandenong	\$8,750.00
Serbian Social Services and Support Inc.	Serbian Social Services and Support Inc. Activities	\$5,000.00
Serbian Sports Centre	2024 SSC SPRING FOOTBALL CARNIVAL	\$9,000.00
Southern Cross Kids' Camps	Southern Cross Kids' Camps - Endeavour Camp 2024	\$10,000.00
Springvale Neighbourhood House	Try-It Club	\$4,800.00
St Martins Youth Arts Centre	Young Changemakers: Dandenong	\$10,000.00
The Water Well Project	Health Education Sessions for Migrant, Refugee and Asylum Seeker Communities	\$8,000.00
United Cultural Support Inc	Drivers Education Program	\$5,000.00
Victorian Afghan Associations Network	Afghan Youth Festival	\$4,500.00
Victorian Masters Athletics Springvale	Membership Drive to increase Women Participation	\$4,000.00
Wellsprings for Women	Improving Migrant Women's Access to Local Services (The Project)	\$8,000.00
	Total	\$109,460.00



# 4.2.4 Re-appointment of Director - Dandenong Market Pty Ltd (DMPL)

Responsible Officer:Executive Director Corporate DevelopmentAttachments:Nil

# **Executive Summary**

1. This report recommends that Council re-appoint Mr Jerome Gauder as a Non-Executive Director of Dandenong Market Pty Ltd for a further two (2) year term commencing 14 December 2023.



#### Background

- 2. Dandenong Market Pty Ltd (DMPL) was established in September 2012 as a means of Council establishing a skills-based Board to drive the strategic direction and operations of the Dandenong Market. Since then, the Board has provided an extremely valuable service to Council and the Market has continued to evolve and develop including initiatives such as the introduction of Sunday trading, night markets and a full program of festivals and events.
- 3. The Market is an extremely valuable asset, not only to the City of Greater Dandenong, but also to the region, and acts as an important community networking vehicle that brings together people from all different backgrounds in the one (1) location. It also remains a reliable source of fresh produce and goods at very reasonable prices.
- 4. DMPL originally consisted of five (5) Directors which were appointed by Council under the terms of the DMPL Constitution (which requires Director appointments to be made by the Shareholder (Council)). Mr Gauder joined the Board under a formal Council resolution on 14 December 2020. Mr Gauder was previously a member of the inaugural DMPL Board from 2012 to 2014, only resigning to move interstate for new employment.

#### Key Points / Issues / Discussion

5. It is proposed that Council reappoints Mr Jerome Gauder as Non-Executive Director of Dandenong Market Pty Ltd for a further two (2) years commencing 14 December 2023 which will take him up to five (5) years of continuous service.

#### **Community and Stakeholder Consultation**

6. As this is a reappointment, the position of Director has only been discussed with the Chairperson of DMPL and the General Manager Dandenong Market.

#### Links to the Community Vision and Council Plan

- 7. This report is consistent with the following principles in the Community Vision 2040:
  - Safe and peaceful community.
  - Education, training, entrepreneurship and employment opportunities.
  - Embrace diversity and multiculturalism.
- 8. This report is consistent with the following strategic objectives from the Council Plan 2021-25:
  - A socially connected, safe and healthy city.
  - A city that respects and celebrates diversity, our history and the arts.
  - A city of accessible, vibrant centres and neighbourhoods.
  - A green city committed to a sustainable future.
  - A city that supports entrepreneurship, quality education and employment outcomes.
  - A Council that demonstrates leadership and a commitment to investing in the community.



#### Legislative and Policy Obligations

- 9. This report has considered Council's legislative and policy obligations (where applicable) as outlined in the Report Considerations section detailed in the front of this Agenda. The applicable obligations considered and applied are:
  - The Overarching Governance Principles of the Local Government Act 2020.
  - Victorian Charter of Human Rights and Responsibilities 2006.
  - Related Council Policies, Strategies or Frameworks.

#### Conclusion

- 10. Under the Constitution that governs Dandenong Market Pty Ltd (DMPL), Clause 9.1 provides that the number of company directors shall be not less than two (2) nor more than five (5). It further provides that the Shareholder (Council) may, by resolution, appoint a person as a Director for a term up to three (3) years.
- 11. It also allows for a Director who has reached the end of the term of their appointment to be eligible for re-appointment, provided that their total continuous term of appointment as a director is not more than nine (9) years.
- 12. DMPL currently operates with five (5) Director positions. The purpose of this report is to recommend the reappointment of one Director for a further two (2) years under the rules of the DMPL Constitution.

#### Recommendation

That Council re-appoints Mr Jerome Gauder as a Non-Executive Director of Dandenong Market Pty Ltd for a further two (2) years commencing 14 December 2023 and concluding on 13 December 2025.



#### 4.2.5 Report on Matters Discussed at Councillor Briefing Sessions and Pre-Council Meetings

Responsible Officer:	Executive Director Corporate Development
Attachments:	Nil

#### **Executive Summary**

- 1. As part of Council's ongoing efforts to improve transparency in Council processes, matters discussed at Councillor Briefing Sessions & Pre-Council Meetings (other than those matters designated to be of a confidential nature) are reported on at Council meetings.
- 2. The matters listed in this report were presented to Councillor Briefing Sessions & Pre-Council Meetings during the period 16 October 13 November 2023.
- 3. This report recommends that the information contained within it be received and noted.



#### Background

- 4. The Executive Team and associated staff at Greater Dandenong City Council host Councillor Briefing Sessions and Pre-Council Meeting on a regular basis (weekly) to inform Councillors about the work officers are undertaking, share information, obtain feedback and discuss strategies and options for current and future work.
- 5. To ensure transparency in this process matters discussed at Councillor Briefing Sessions and Pre-Council Meetings (other than those matters designated to be confidential under the Local *Government Act* 2020) are reported on at Council meetings. This report represents matters discussed at the Councillor Briefing Sessions & Pre-Council Meetings during the period 16 October – 13 November 2023.

#### **Matters Presented for Discussion**

ltem		Councillor Briefing Session/Pre- Council Meeting
1.	<b>Risk Appetite Framework</b> Councillors were provided with some insights into the organisation's risk appetite with further strategic work to follow at a councillor workshop.	Councillor Briefing Session (CBS) – 16 October 2023
2.	<b>Aged and Disability Services Review</b> Councillors and officer discussed the options available for proposed consultation being undertaken for the Aged and Disability Services Review.	CBS – 16 October 2023
3.	<ul> <li>General Discussion</li> <li>Councillors and officers briefly discussed the following topics: <ul> <li>a) the outcome of the Voice referendum and its impact on First Nations staff and community members;</li> <li>b) the Israel/Hamaz conflict and its impacts on Greater Dandenong's communities;</li> <li>c) the Victorian Electoral Commission's current electoral boundary review;</li> <li>d) Council's Instrument of Delegation to the Chief Executive Officer;</li> <li>e) roadworks occurring in Perry Road, Keysborough;</li> <li>f) concerns related to delays in works on the Keysborough Community Hub;</li> <li>g) Ross Reserve works and funding; and</li> <li>h) Agenda items for the Council Meeting on 23 October 2023.</li> </ul> </li> </ul>	CBS – 16 October 2023
4.	General Discussion Councillors and officers briefly discussed the following topics:	Pre-Council Meeting (PCM) – 23 October 2023



	<ul> <li>a) the State Government's Container Deposit Scheme and proposed vending machines in Greater Dandenong; and</li> <li>b) Agenda items for the Council Meeting on 23 October 2023.</li> </ul>	
5.	Councillor Representation on Council Groups, Committees, Peak Bodies and Regional OrganisationsCouncillors and officer discussed nominations for representatives on Council groups, community committees, peak bodies and regional organisations for endorsement at the Council Meeting to Elect the Mayor and Deputy Mayor.(Note: Cr Memeti declared a Conflict of Interest in this item when representation for Dandenong Market Pty Ltd was discussed. He left the room for discussion on this item.)	CBS – 8 November 2023
6.	<b>Council Meeting to Elect Mayor and Deputy Mayor</b> Councillors and officers discussed the processes involved in electing the Mayor and Deputy Mayor.	CBS – 8 November 2023
7.	<ul> <li>General Discussion</li> <li>Councillors and officers briefly discussed the following topics: <ul> <li>a) delays to the opening of the Thomas Carroll Pavilion;</li> <li>b) iCook Foods Supreme Court rulings handed down 13 November 2023;</li> <li>c) signage and wayfinding throughout Springvale and the No. 8 multideck;</li> <li>d) the Dandenong Show held over the weekend; and</li> <li>e) Agenda items for the Council Meeting on 13 November 2023.</li> </ul> </li> </ul>	PCM – 13 November 2023

#### **Apologies**

- 6. Councillors Tim Dark, Eden Foster, Angela Long and Bob Milkovic submitted apologies for the Councillor Briefing Session held on 16 October 2023.
- 7. Councillor Eden Foster submitted an apology for the Pre-Council Meeting held on 23 October 2023.
- 8. Councillors Tim Dark, Eden Foster, Rhonda Garad and Loi Truong submitted apologies for the Councillor Briefing Session held on 8 November 2023.
- 9. Councillors Eden Foster, Rhonda Garad, Sophie Tan and Loi Truong submitted apologies for the Pre-Council Meeting held on 13 November 2023.



#### Legislative and Policy Obligations

- 10. Section 9 of the Local Government Act 2020 (LGA2020) states that a Council must in the performance of its role give effect to the overarching governance principles.
- 11. Reporting on matters discussed at Councillor Briefing Sessions and Pre-Council Meetings gives effect to the overarching governance principles (in particular, section 9(i) of the Local Government *Act* 2020) in that the transparency of Council actions and information is ensured.

#### Recommendation

That the information contained in this report be received and noted.



#### 4.2.6 List of Registered Correspondence to Mayor and Councillors

Responsible Officer:	Executive Director Corporate Development

- Attachments:
- Executive Director Corporate Development
   Correspondence Received 6-17 November 2023 [4.2.6.1 2 pages]

#### **Executive Summary**

1. Subsequent to past Council resolutions in relation to the listing of registered incoming correspondence addressed to the Mayor and Councillors, Attachment 1 to this report provides a list of this correspondence for the period 6-17 November 2023.

#### Recommendation

That the listed items for the period 6-17 November 2023 provided in Attachment 1 to this report be received and noted.

ATT 4.2.6.1 Correspondence Received 6-17 November 2023



Correspondences addressed to the Mayor and Councillors received between 06/11/23 & 17/11/23 - for officer action - total = 0

Correspondence Name

Correspondence Date Record Created Dated

User Currently Assigned

Objective ID

NB: Users assigned may have changed by the time of the Council Meeting. Correct at time of report production only.

#### ATT 4.2.6.1 Correspondence Received 6-17 November 2023

# **Objective**

CONNECTED. COLLABORATIVE. COMMUNITY.

#### Correspondences addressed to the Mayor and Councillors received between 06/11/23 & 17/11/23 - for information only - total = 3

Correspondence Name An email from Boomerang Alliance asking Council to sign a petition to cut plastic packaging by 20% and introduce a 30% reusable packaging target.	Correspondence Dated 06-Nov-23	Date Record Created	Objective ID A10327188	User Currently Assigned Mayor & Councillors
An email from a local resident asking who is the Yarraman Ward representative while Cr Foster is on a leave of absence.	09-Nov-23	09-Nov-23	A10335097	Mayor & Councillors
A request from Airline Marketing for the contact details of Cr Eden Foster.	15-Nov-23	16-Nov-23	A10357737	Mayor & Councillors

NB: Users assigned may have changed by the time of the Council Meeting. Correct at time of report production only.



### 5 NOTICES OF MOTION

#### 5.1 NOTICE OF MOTION NO. 33 - CONFLICT IN GAZA

Responsible Officer:

Attachments:

Executive Director Community Strengthening Manager Governance, Legal & Risk Nil

#### Preamble

- 1. The City of Greater Dandenong is renowned for its rich cultural tapestry and is home to a significant Middle Eastern community. In Greater Dandenong, up to 30% of the population are Muslim, with this figure rising to as much as 60% in the central Dandenong area.
- 2. The tragic conflict in Gaza casts a long shadow over our community, deeply affecting the lives of many residents. The anguish and distress stemming from this conflict transcend geographical limits, profoundly influencing the mental health, social interactions and overall wellbeing of our people. Numerous community members have strong familial bonds, as well as deep cultural and religious connections, with individuals in the conflict zones, making the news from Gaza not just distant headlines but personal stories of concern.
- 3. The entire Dandenong community is deeply shaken by the tragic loss of over 11,000 lives, almost half of whom were children, a stark reminder of the conflict's devastating human toll. Moreover, the repercussions of this conflict often spark intense discussions and tensions among various groups in Dandenong, highlighting an urgent need for enhanced solidarity, deeper understanding and robust community support. This situation compels us to respond with compassion and concerted action, recognizing the interconnectedness of our global community.

#### **Motion**

That Council responds to the conflict in Gaza with:

1. Recognition and Solidarity:

Greater Dandenong City Council formally recognises the significant impact of the Gaza conflict on our community, particularly affecting residents with personal, familial, cultural and religious ties to the region. We stand in solidarity with all those affected by this conflict, advocating for peace and stability;

#### 2. Interfaith and Intercultural Dialogues:

Greater Dandenong City Council commits to facilitating interfaith and intercultural dialogues to promote mutual understanding, respect and peace among different community groups within Greater Dandenong.

- 3. Calls for Advocacy and Action:
  - (a) Greater Dandenong City Council (Council) urges the Victorian Government to advocate to the Federal Government for a ceasefire and a just, sustainable peace, including an end to the occupation of the Palestinian Territories;
  - (b) Council calls for the Victorian Government to end its relationship with any companies whose weapons are used in the Gaza conflict;



- (c) Council calls on the Australian State and Federal Governments to demand an immediate ceasefire among all parties in the Gaza conflict, the unconditional release of all hostages, and an end to the siege of Gaza;
- (d) Council condemns any war crimes committed by Hamas and the State of Israel;
- (e) Council calls for all war crime perpetrators in the Gaza conflict to be held accountable in accordance with international law;
- (f) Council condemns anti-Semitism, Islamophobia and racism in all forms, both in Australia and internationally;
- (g) Council calls on the Australian State and Federal Government to acknowledge that peace necessitates an end to illegal occupation of the Palestinian Territories; and
- (h) Council calls on the Australian State and Federal Governments to recognise statements by seven United Nations Special Rapporteurs about campaigns contributing to crimes against humanity in Gaza.

# 6 REPORTS FROM COUNCILLORS/DELEGATED MEMBERS AND COUNCILLORS' QUESTIONS

The principal purpose of this item in the Council Meeting Agenda is for Councillors to report on their attendance, observations or important matters arising from their liaison or representation with groups for which the Councillor has been formally appointed by Council. In accordance with the documented 'protocol' that applies to either liaisons or representatives, Councillors should raise matters of importance during this item. Other matters may also be reported.

If a Councillor chooses to speak, the name of the conference/event and the Councillor will be noted in the Minutes for that meeting. If a Councillor requires additional information on the conference/event to be listed in the Minutes, they must submit it in writing to a Governance staff member by 12.00pm the day following this Council Meeting.

Question time is provided to enable Councillors to address questions to members of Council staff. The guidelines for asking questions at a Council meeting are included in the current Governance Rules.

Councillors have a total of 15 minutes each to report on their attendances at meetings, conferences or events and to ask questions of Council staff.

## 7 URGENT BUSINESS

No business may be admitted as urgent business unless it:

- a) relates to or arises out of a matter which has arisen since distribution of the Agenda; and
- b) cannot safely or conveniently be deferred until the next ordinary meeting and unless agreed to by a majority of those Councillors present at the meeting.

# 8 CLOSE OF BUSINESS